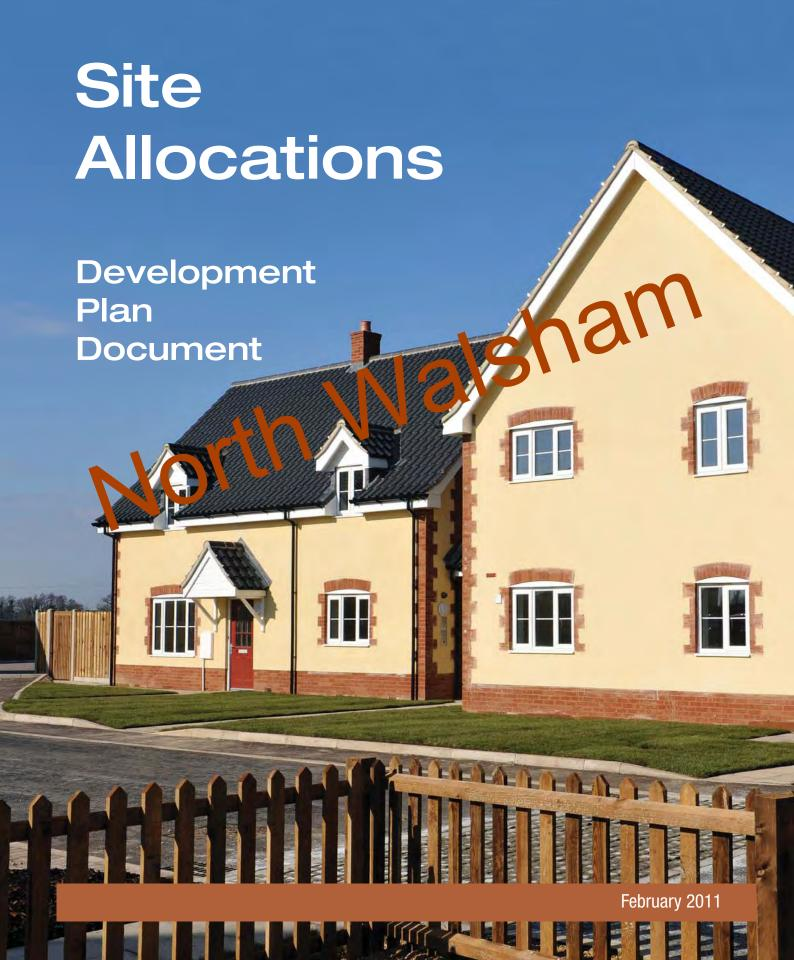
NORTH NORFOLK Local Development Framework





North Norfolk District Council Planning Policy Team

Telephone: 01263 516318

E-Mail: planningpolicy@north-norfolk.gov.uk Write to: Planning Policy Manager, North Norfolk District Council, Holt Road, Cromer, NR27 9EN

www.northnorfolk.org/ldf

All of the LDF Documents can be made available in Braille, audio, large print or in other languages. Please contact 01263 516318 to discuss your requirements.



Foreword

We are privileged to live and work in a beautiful area. The things we enjoy about North Norfolk are often the result of the activities of local communities and the environment. Sometimes these are incidental, sometimes they have evolved over a very long time, sometimes they are planned; whatever the case we need to try and ensure that future communities can enjoy the same kind of North Norfolk that we do. That is not to say that things will remain the same; the area faces many pressures and challenges, including meeting people's housing needs, providing well-paid jobs, protecting the environment and addressing the threats from flood risk and coastal erosion.

The process of preparing new planning documents is a long and complex one. We have spent a great deal of time exploring the issues, options, and considering alternatives, consulting with a wide range of organisations, and speaking to the community. This process has allowed us to discuss many issues with many people and this has provided a solid foundation on which to present the sites which are allocated for a variety of uses.

This allocations document has been prepared to accord with the vision, objectives and strategic policies of the adopted Core Strategy. It reflects the vision, and defines it in detail, by identifying (allocating) specific areas of land for different types of new development, such as housing, employment, retail, open space and other uses. These allocations are shown on the Proposals Map.

I would like to thank all those who have contributed to the development of this document and look forward to your continuing involvement in planning the future of North Norfolk.





Councillor Clive Stockton
Deputy Leader of the Council

Cabinet Portfolio Holder for Planning Policy, Coastal Management and Economic Development.

Chairman of the Local Development Framework Working Party.

Member of North Norfolk District Council for Waterside Ward.

North Norfolk Site Allocations

Foreword

Introduction

1	Intro	duction	2
	1.1	Local Development Framework	2
	1.2	Purpose of this document	2
	1.3	How to use this document	3
	1.4	What happens next?	3
2	Policy Context		
	2.1	National & Local Policy	6
3	Site Selection		
	3.1	Site Selection Process	10
	3.2	Sustainability Appraisal	12
	3.3	Appropriate Assessment	13
	3.4	Deliverability	13
S	ite	Details	
4	Alloc	ations for Cromer	16
	4.1	Residential: Land Adjacent to East Coast Motors (C01)	18
	4.2	Residential: Land at Rear of Sutherland House, Overstrand Road (C04)	20
	4.3	Mixed Use: Land at Jubilee Lane / Cromer High Station (C07)	22
	4.4	Residential: Land West of Roughton Road (C14)	25
	4.5	Residential: Railway Triangle, Norwich Road (C17)	28
	4.6	Education: Cromer Football Club, Mill Road (ED2)	30
	4.7	Retail: Land Between Louden Road & Church Street (ROS3)	32
	4.8	Retail: Land South of Louden Road (ROS4)	34
5	Alloc	ations for Fakenham	38
	5.1	Mixed Use: Land North of Rudham Stile Lane (F01)	40
	5.2	Residential: Land Between Holt Road & Greenway Lane (F05)	43
	5.3	Retail: Land at Fakenham Town Centre (ROS6)	45
6	Alloc	ations for Holt	50
	6.1	Residential: Land West of Woodfield Road (H01)	52
	6.2	Residential: Land at Heath Farm / Hempstead Road (H09)	54

	6.3	Car Park: Land at Thornage Road (CP10)	57
7	Alloc	ations for Hoveton	60
	7.1	Residential: Land Adjacent to Doctors Surgery, Stalham Road (HV03)	62
8	Alloc	ations for North Walsham	66
	8.1	Mixed Use: Land at Norwich Road / Nursery Drive (NW01)	69
	8.2	Mixed Use: Land off Laundry Loke (NW25)	72
	8.3	Residential: North Walsham Football Club (NW28a)	74
	8.4	Mixed Use: Paston College Lawns Site (NW44)	77
	8.5	Employment: Land off Cornish Way (E10)	79
	8.6	Education: Paston College Relocation (ED1)	81
	8.7	Retail: Vicarage Street Car Park (ROS8)	83
9	Alloc	ations for Sheringham	86
	9.1	Residential: Land Adjoining Seaview Crescent (SH04)	89
	9.2	Residential: Land Adjoining Morley Hill (SH05)	91
	9.3	Residential: Land Rear of Sheringham House (SH06)	93
	9.4	Residential: Land at Holway Road, Opposite Hazel Ave (SH14)	95
	9.5	Retail: Site Adjacent Clock Tower (ROS5)	97
10	Alloc	ations for Stalham	100
	10.1	Mixed Use: Land Adjacent to Church Farm, Ingham Road (ST01)	102
	10.2	Employment: Land South of Weavers Way, Adjacent to A149 (E12)	104
11	Alloc	ations for Wells-next-the-Sea	108
	11.1	Residential: Land at Market Lane (W01)	110
	11.2	Car Park: Land North of Freeman Street (CP2)	112
12	Alloc	ations in Service Villages	116
	12.1	Allocations for Aldborough	118
	12.2	Allocations for Bacton	121
	12.3	Allocations for Blakeney	126
	12.4	Allocations for Briston	128
	12.5	Allocations for Catfield	133
	12.6	Allocations for Corpusty	135
	12.7	Allocations for Happisburgh	138
	12.8	Allocations for Horning	141
	12.9	Allocations for Little Snoring	144

12.10 Allocations for Ludham	148		
12.11 Allocations for Mundesley	152		
12.12 Allocations for Overstrand	157		
12.13 Allocations for Roughton	161		
12.14 Allocations for Southrepps	164		
12.15 Allocations for Walsingham	168		
12.16 Allocations for Weybourne	170		
13 Allocations in Other Areas	176		
13.1 Tattersett Business Park	176		
Monitoring & Implementation 14 Monitoring & Implementation			
Appendices			
A Glossary	192		

1.1 Local Development Framework

- 1.1.1 The Planning and Compulsory Purchase Act 2004 established a new system of local development planning in England, called the Local Development Framework (LDF). As a consequence of this legislation, the North Norfolk LDF has replaced the North Norfolk Local Plan (the Local Plan). As with the Local Plan, the North Norfolk LDF covers the whole of the administrative area of North Norfolk District except that part lying within the Broads Executive Area, for which the local planning authority is the Broads Authority. That part of the District is covered by the Broads LDF.
- 1.1.2 The North Norfolk LDF comprises of a number of documents. The **Core Strategy** sets out the key elements of the planning framework for North Norfolk and includes policies relating to the broad quantities, types and distribution of development together with detailed policies which are used by the Council when reaching decisions on planning applications. It was adopted by the Council in September 2008 and covers the period to 2021, however it can be reviewed on a regular basis during that time.
- **1.1.3** The adoption of the Core Strategy has provided the context for this document. In particular it provides the framework for:
 - The quantity of new housing and other development needs;
 - the distribution of these new developments;
 - the types of sites required, and;
 - the expected timing and phasing of new development.
- 1.1.4 This **Site Allocations** document has been prepared to accord with the vision, objectives and strategic policies of the adopted Core Strategy. It reflects the vision, and defines it in detail, by identifying (allocating) specific areas of land for different types of new development. These allocations are shown on the **Proposals Map**.

1.2 Purpose of this document

- **1.2.1** The objective of this document is to ensure that sites are identified and made available to meet the development needs of the District in accordance with the aims of the adopted Core Strategy, namely:
 - Core Aim 1 To address the housing needs of the whole community.
 - Core Aim 2 To provide for sustainable development and mitigate and adapt to climate change.
 - Core Aim 3 To protect the built and natural environment and local distinctive identity
 of North Norfolk, and enable people's enjoyment of the resource.
 - Core Aim 4 To mitigate and adapt to impacts of coastal erosion and flooding.
 - Core Aim 5 To develop a strong, high value economy to provide better job, career and training opportunities.
 - Core Aim 6 To improve access for all to jobs, services, leisure and cultural activities.
- 1.2.2 In preparing this document the Council has considered the options for allocating land and, following a Sustainability Appraisal, Appropriate Assessment, local consultation, and consideration of how and when sites might be developed, has identified the sites which it considers best meet the needs of the local area and deliver the aims of the Core Strategy.

1.2.3 The document does not identify all future development sites. Many, mainly small scale, developments will occur within the established built up parts of towns and villages, perhaps as the consequence of the redevelopment of an area. The location of such developments, sometimes called 'windfall' or 'infill' development, and when they might occur, is difficult to predict and consequently these sites are not identified. Similarly the Council operates a policy of allowing developments of affordable housing on sites which are not formally identified for housing development and, as with windfall developments, the location of these are not known at this time. The Council has nevertheless made allowance for these 'exception' sites and 'windfall' developments in assessing the overall amount of housing land that should be released to meet identified needs.

1.3 How to use this document

- 1.3.1 This document is divided into sections, each of which deals with a different town or village in the District. Each section summarises the development needs identified in the adopted Core Strategy for each settlement and the identified allocations to meet these needs. Each allocation is shown on a map and accompanied with a brief description and justification.
- **1.3.2** Before development can proceed on any of the allocations it will be necessary to secure planning permission. Planning applications will be determined in accordance with the policies of the adopted Core Strategy together with the Site Specific policies included within this document. Each policy is highlighted within a coloured box.
- 1.3.3 A number of other documents have been published as either background or evidence to support the site allocations. These include a Sustainability Appraisal, Appropriate Assessment, a Strategic Housing Land Availability Assessment, and a statement of how the Council has involved the public and other key stakeholders in the preparation of the plan. Further details are included in Chapter 3. Copies of these and all other documents referred to can be made available on request, or can be viewed on the Council's website: www.northnorfolk.org.
- **1.3.4** This document includes a number of terms which have a specific meaning. A list of definitions can be found in Appendix A.

1.4 What happens next?

- 1.4.1 The 'allocation' of land for development does not replace the need for planning permission. It is a statement of policy against which (amongst other things) planning applications will ultimately be determined. Consequently, this document does not include precise details of likely development as these details will only be available when individual planning applications are made on the sites identified. These planning applications will be subject to the same consultation procedures as all other planning applications. Where the Council considers that development should only take place if specific conditions are complied with, these are included within the document. Future planning applications are expected to comply with these conditions, and others that may be imposed at the time, unless there are very good reasons for departing from them. Many of these requirements arise from the adopted policies of the Core Strategy which state that all larger scale residential developments should:
 - include, where it is viable, a high proportion of new dwellings that are affordable (45-50%);

- that the mix of dwellings include a greater proportion of smaller homes (40% two bedroom or less) and homes which are suitable for occupation by the elderly, infirm, or those with mobility difficulties (20%);
- that all homes are built to improved environmentally friendly standards including requirements that dwellings are energy efficient and that more of the energy needs are generated on the site, that measures are incorporated to minimise the use of resources such as water, and that all dwellings are designed to a high quality which reinforces local distinctiveness; and
- that those building homes contribute to the provision of local facilities such as open space or school places where there is a deficiency in these facilities.
- **1.4.2** These are standard requirements for most residential development proposals and are applicable to each of the sites allocated in this document.
- 1.4.3 This document takes account of the development needs of the District until approximately 2021. This means that it is expected that the allocations will be implemented, by this time although the precise timing of development will be dependent upon the investment decisions of both the public and private sector and the availability of key infrastructure.
- 1.4.4 A framework will be put in place to monitor the implementation of the allocations and evaluate their effectiveness. A decision will be taken about when to review and / or replace the adopted development plan documents in the light of the monitoring results and having regard to changes in the policy context or local economic, or environmental conditions. For further information see Chapter 14 'Monitoring & Implementation'.

2.1 National & Local Policy

- 2.1.1 The Site Allocations in this document conform with the adopted Core Strategy which was prepared in parallel with this Plan. The Core Strategy document sets out the overarching visions for North Norfolk and for each of the eight largest settlements. These, in turn, build on the aims of the North Norfolk Sustainable Community Strategy. The Core Strategy outlines in general terms where development should take place, and it was prepared taking into account the most up-to-date national planning guidance and the regional planning framework outlined at the time in the Draft East of England Plan (Regional Spatial Strategy for the East of England). In addition to tackling the general themes addressed by national and regional guidance it addresses the issues that have been identified locally, through the Community Strategy and the preparation of the LDF, such as the nature of development that is needed, its scale, and geographical location.
- 2.1.2 The Core Strategy proposes that most new development in the District should be concentrated in four of the larger towns in North Norfolk, namely, Cromer, Fakenham, Holt and North Walsham, with lower levels of development in Hoveton, Sheringham, Stalham and Wells-next-the-Sea. In addition, the Strategy indicates that small-scale housing development is necessary to meet identified local needs in some of the larger villages in the District and that the service role of these villages should be protected and if possible enhanced. The following settlements have been identified as 'Service Villages' and this plan proposes small scale developments in each village where suitable sites are available: Aldborough, Bacton, Blakeney, Briston, Catfield, Corpusty, Happisburgh, Horning, Little Snoring, Ludham, Mundesley, Overstrand, Roughton, Southrepps, Walsingham and Weybourne.
- 2.1.3 In respect of the amount of new housing development, the Core Strategy requires that North Norfolk should plan to provide for at least 8,000 new dwellings between 2001 and 2021. According to the latest information⁽¹⁾ approximately 3,287 of these dwellings have been built since 2001, a further 1,600 have planning permission, and it is estimated that an additional 1,850 dwellings will occur as windfall development. Therefore some 6,737 of the 8,000 dwelling requirement is accounted for. The remainder, some 1,263 dwellings, will be accommodated on the allocated sites in this Plan. Additionally, there is a national policy requirement⁽²⁾ for local planning authorities to maintain a supply of building land which will be adequate to meet housing development needs over the next 15 years. The Core Strategy consequently suggests that land should be allocated for between 2,700 and 3,400 dwellings so that, not only will the 8,000 dwelling requirement be met, but also suitable development sites will continue to be available in the years immediately following the period covered by this plan. In accordance with the Strategy, this Plan allocates sufficient land to accommodate in the region of 3,300 additional dwellings.
- 2.1.4 The North Norfolk Community Strategy⁽³⁾ identified a number of priorities for the District which were grouped into 3 outcomes:
 - Improved housing
 - Better jobs and prospects
 - Sustaining a high quality of life a nice place to live, work and visit

Housing Land Availability Study, April 2010

² Planning Policy Statement 3 (PPS3) - Housing

³ North Norfolk Community Partnership, Sustainable Community Strategy, 2008-2011

- 2.1.5 These themes are integral to the Core Strategy aims and inherent throughout the document. This Site Allocations document seeks to deliver these themes through allocations of land for a variety of new development.
- 2.1.6 The high levels of need for affordable housing in the District were influential in the preparation of new housing policies in the Core Strategy. This need underpins policies in relation to the quantity of housing to be provided, the affordability, tenure and size of new dwellings, and where this new development should take place. The allocations of development sites in this document are an essential element of the Council's Housing Strategy and they are made, in part, in order deliver a 'step change' in addressing the affordable housing needs of the District. Developers and landowners should expect the Council to require the specified proportion of affordable dwellings on each of the allocations and this should be reflected in realistic land purchase prices and valuations.
- 2.1.7 Retailing is an important part of the North Norfolk economy. There is an identified need ⁽⁴⁾ in some of the District's towns for improved shopping facilities (non food) and national policy advises that such development should be located within town centres. The Core Strategy states that significant new retail developments should be focused in the larger town centres in the District, and suitable sites are identified in this document at Cromer, Fakenham, North Walsham and Sheringham where opportunities exist to extend the choice of shopping facilities and improve the appearance of town centres.
- 2.1.8 The Core Strategy and this Site Allocations Plan also respond to the changing nature of employment and identify sufficient opportunities for new employment, including ensuring that a sufficient supply of land is available to provide a choice of investment opportunities in the main employment centres in the east, central and western areas of the District. This plan also makes a number of mixed use allocations where it is expected that additional employment generating development will be provided alongside the proposed new dwellings as part of the comprehensive development of each area.
- 2.1.9 Opportunities for outdoor recreation and access to open space are important for the health and well-being of the local population and creating a high quality of life. A study ⁽⁵⁾ suggests that in some areas of the District there is a deficiency in good quality open space either in terms of the quantity of land available or the quality of space / equipment. New development will be expected to contribute towards addressing these deficiencies and a number of the new allocations will include significant additional areas of Public Open Space. These new open spaces are an integral part of the Council's overall development strategy and should be provided as an early part of each development that requires such provision.
- 2.1.10 The themes identified in the Community Strategy carry through to the sustainability appraisal process and collectively the allocations in this plan seek to address locally identified needs in a manner that accords with the principles of sustainability. More details are contained in Chapter 3 'Site Selection' and the separate Sustainability Appraisal report that accompanies this document.
- 2.1.11 North Norfolk District is bounded by Kings Lynn and West Norfolk, Breckland, Broadland and Great Yarmouth local authority areas. Parts of North Norfolk are covered by the Broads Authority. The Council works closely with these authorities and regular meetings ensure co-operation on cross-boundary issues. The allocations made in this document have taken account of the spatial plans of adjacent authorities. Cross boundary issues include the capacity of shared services and infrastructure to accommodate the scale of growth proposed and assessment of the likely combined impacts of development on issues such as traffic circulation, landscape impact and character, impacts on wildlife and so on. This is particularly

⁴ North Norfolk District Retail and Commercial Leisure Study, DTZ Pieda, 2005

⁵ North Norfolk Open Space and Recreation Study 2006

the case where single communities are administered, in parts, by adjacent authorities, as is the case at Hoveton, or where the impacts of development may be noticeable across wider areas.

2.1.12 Spatial planning requires that local planning authorities involve and have regard to other organisations so that activities can be co-ordinated and common objectives agreed. This has been achieved by involving and gathering information from utility and service providers, Local Area Partnerships, statutory bodies such as the Environment Agency, and local groups. Details of this involvement are contained in the Consultation Statement and the results have particularly informed individual site requirements and the phasing of development outlined in Chapter 14 'Monitoring & Implementation'.

3.1 Site Selection Process

- 3.1.1 The allocations in this document have satisfied a number of tests:
 - They are in compliance with the Core Strategy, and central Government Planning Policy Statements;
 - they are based on a robust evidence base and investigation of needs and issues of the area determined from research and the participation of key stakeholders;
 - they are considered the most appropriate when considered against a wide range of reasonable alternatives;
 - their suitability for development has been tested by a process of Sustainability Appraisal,
 Appropriate Assessment, and stakeholder participation; and
 - sites are, or will be, available and development will be delivered within the plan period.

Compliance with Policy

3.1.2 The Core Strategy sets out the future role and function of each settlement and consequently the framework for changes that are being promoted. The Site Allocations document is the delivery vehicle for many of these changes and has therefore had regard to the housing requirement set out in the Core Strategy and the spatial objectives for each settlement where relevant.

Evidence Base - Research and Participation

- 3.1.3 A number of studies were commissioned as part of LDF preparation and these are referred to throughout the document. These helped provide an understanding of issues facing the District and identified site specific considerations such as requirements for additional public open space, new retail sites, etc. These studies are available on the North Norfolk LDF website.
- 3.1.4 The allocations made in this document follow various stages of stakeholder and public participation. This included workshops with local stakeholders, discussions with statutory bodies, public consultation on 'preferred options' and further contact with Parish and Town Councils regarding consideration of alternative sites. This enabled an understanding of the community's view and also an understanding of delivery issues such as the capacity of schools and infrastructure in the area. The following diagram outlines the key stages of stakeholder and public consultation.

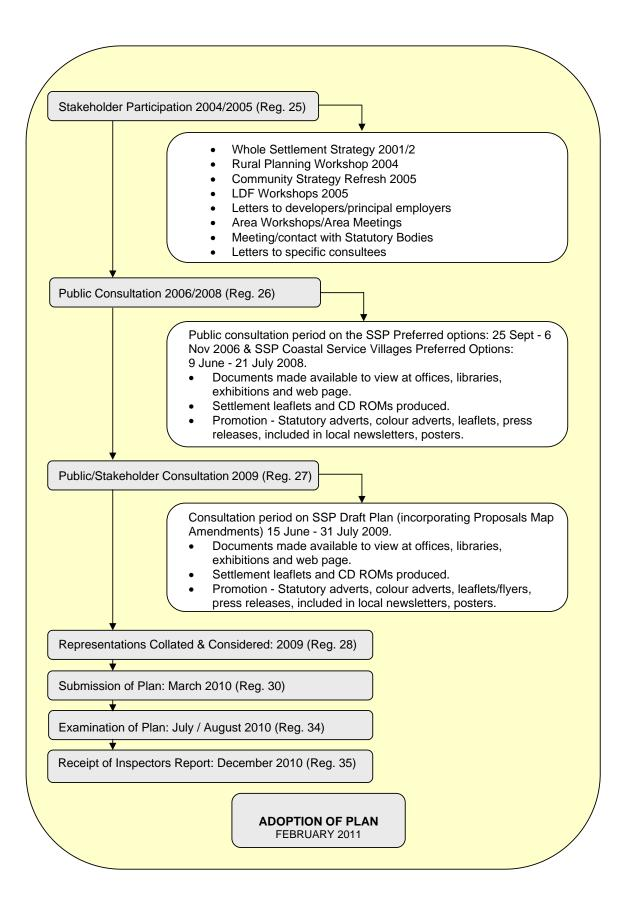


Figure 3.1 Site Specific Proposals Consultation Process Flowchart

Consideration of Alternatives

- 3.1.5 Many sites were suggested to the Council as having potential for development and the Council has identified further sites that may have the potential to provide housing through the preparation of a Strategic Housing Land Availability Assessment⁽⁶⁾. Not all of these sites are suitable or available for development and the Council therefore needed to assess the options in order to make choices about which of the sites should be allocated.
- 3.1.6 The selection process is informed by a combination of Sustainability Appraisal, Appropriate Assessment, public and stakeholder consultation, and assessments of site availability and deliverability. All sites suggested for development were considered and recommendations on site selection were taken to Council committees for approval by elected Members prior to inclusion in this document.

3.2 Sustainability Appraisal

- 3.2.1 Sustainability Appraisal (SA) is a process used to appraise the likely social, economic and environmental implications of development and is used throughout plan preparation to ensure that sustainability principles are embedded in the Plan rather than being considered as a 'bolt on' extra. It ensures that the Plan addresses locally identified needs in a manner that accords with the principles of sustainability. Sustainability is a cornerstone of the Government's approach to new development and it follows that unsustainable sites should not be selected for development.
- 3.2.2 As a first step in the process a Scoping Report⁽⁷⁾ was prepared to describe the social, environmental and economic characteristics of North Norfolk, identify the issues facing the district and establishing a series of sustainability objectives that would be used to appraise the Core Strategy and Site Allocations documents.
- 3.2.3 A series of criteria were used to appraise or 'score' the social, economic and environmental consequences of each allocation. In summary, they cover the following issues and the scoring system adopted weighs in favour of sites that have been previously developed, are well integrated, have minimal environmental impact and provide a safe and suitable location for new development.
 - an assessment of flood risk and coastal erosion risk;
 - the existence of any other significant constraints such as proximity to hazardous installations, etc;
 - consideration of public transport accessibility;
 - suitability of local infrastructure (e.g. highways, water supply, drainage, etc);
 - consideration of any other designations or physical constraints that would materially affect the proposal;
 - an assessment of how well integrated the site is within the settlement, taking account
 of pedestrian and cycle routes to key facilities and the relationship with and proximity
 to existing residential areas, public open space and other services;
 - an assessment of the environmental impact of the proposed site with reference to landscape, townscape, land drainage, biodiversity and other factors; and
 - consideration of possible alternative uses of each site including retaining sites in their current use.

3.2.4 Further details of this process, including results of individual site appraisals, is outlined in the Sustainability Appraisal Report that accompanies this document.

3.3 Appropriate Assessment

- 3.3.1 The Habitats and Birds Directives protect sites of exceptional importance in respect of rare, endangered or vulnerable natural habitats and species within Europe. These sites are referred to as 'European Sites', or 'Natura 2000 sites', and consist of Special Areas of Conservation (SACs), Special Protection Areas (SPAs) and Offshore Marine Sites (OMSs).
- 3.3.2 Appropriate Assessment (AA) is required of any plan or project likely to have a significant effect on a European Site, both within and adjacent to the Plan area. The intention is that a plan or project should only be approved after determining that it will not adversely affect the integrity of any European Site. If, in spite of a negative assessment of the implications for the development, and in the absence of alternative solutions, a plan or project must be carried out for reasons of overriding public interest, compensatory measures must be incorporated to ensure that the overall coherence of a European Site is protected.
- 3.3.3 An Appropriate Assessment has been completed for North Norfolk⁽⁸⁾ which identifies a number of mechanisms by which new development could indirectly impact on European Wildlife Sites, and specifies measures to ensure that any actual adverse effect is avoided.
- 3.3.4 These specified measures include a monitoring programme to assess, and respond to, any impacts arising from increased visitation to designated sites, and further work on the potential to affect water quality through discharge of increased nutrient levels if appropriate controls are not first put in place to avoid this. The Council has prepared a Water Infrastructure Statement⁽⁹⁾ that provides information on the capacity of water resources to accommodate the proposed growth and this will be kept under review. Work will also be published on the impacts of visitors on European Wildlife Sites and details of potential mitigation measures, including those funded by developer contributions, will be provided in a Developer Contributions Supplementary Planning Document (SPD).
- 3.3.5 More details are contained in the Monitoring and Implementation section of this document and the policies relating to each site identify where there is a need to agree mitigation works or further study prior to development taking place.

3.4 Deliverability

- 3.4.1 The allocations made in this plan are intended to contribute to meeting the housing requirements of the Core Strategy and to fulfil a number of locally identified needs for other types of development. It is expected that each of the sites, particularly those relating to housing provision, will be developed within the next 10-15 years. In each case the Council has considered if the proposals would represent a suitable use of the site, if the site is likely to be available for the development suggested, and if not, what measures need to be taken, and by whom, to ensure that allocations are deliverable.
- 3.4.2 In many instances the deliverability of an allocation will be dependent upon the actions of others. For example, the Council may grant planning permission for a particular development but land owners, developers and others will decide if they wish to build. Prior to building it may also be necessary to gain other consents and licenses, for example, rights to connect

⁸ North Norfolk Site Specific Proposals Appropriate Assessment, Royal Haskoning, April 2009 and Feb 2010

North Norfolk Water Infrastructure Statement, NNDC, March 2010

to the foul drainage system. It may also be necessary to improve the quality of local services such as ensuring there are sufficient places in local schools or providing more public open space. The deliverability of each of the allocations has been tested through discussions with site owners, service providers and regulatory bodies to establish that they can be implemented. The Authority is satisfied that each allocation represents a suitable use for the site, and that the site is, or will be, available and that the proposed development is deliverable within the period covered by this plan.

- 3.4.3 Many of the sites are nevertheless subject to constraints which will either impact on *how* a site might be developed or *when* a site might be developed. Specific issues facing a site are highlighted within the policy relating to each site. Issues raised by infrastructure providers influenced the broad housing numbers included in the Core Strategy and are highlighted in the settlement specific policies of the Strategy. Where relevant, these are also referred to in the policy relating to each site in order that the infrastructure implications are clear. In particular limited capacity at WwTWs (Waste Water Treatment Works) and the need to comply with the objectives of the Water Framework Directive (which includes the requirements of the Habitats Directive) is an issue across the district. Developers must therefore engage in early discussions with Anglian Water and the Environment Agency. The Implementation and Monitoring section of the Core Strategy includes further details.
- 3.4.4 All allocations will be expected to comply with Core Strategy policy requirements, such as provision of public open space, submission of flood risk assessments and transport assessments, as well as dealing with other issues that may arise through more detailed consideration of future planning applications. These include other environmental constraints not necessarily highlighted in this document. For example, almost all allocations lie over a Principal aquifer and in such locations all reasonable measures must be taken to prevent the input of hazardous substances to groundwater.

- 8.0.1 North Walsham is the largest town in the district, offering a range of services and employment, and is defined as a Principal Settlement in the Core Strategy. The strategy requires that allocations are made for approximately 400 to 550 new dwellings on new sites that are well related to the built up area.
- 8.0.2 There has been significant housing growth in North Walsham in recent years and it is considered important to match future housing growth with provision of employment opportunities and enhanced services.



The town's economy was traditionally dependent on large-scale manufacturing where jobs have been lost in the last decade leaving a mix of brownfield and greenfield employment land available for future development. It is important that this is delivered so that job opportunities are provided alongside the proposed housing growth.

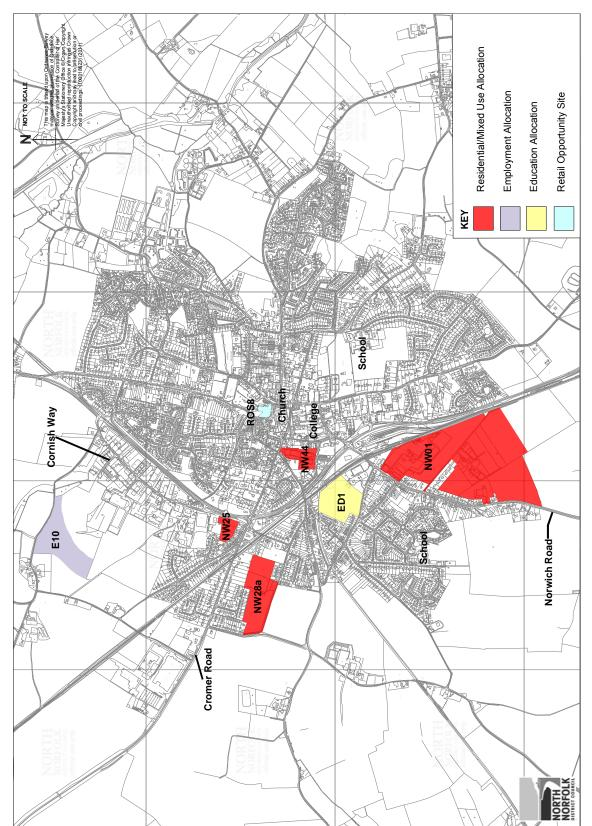
- 8.0.3 North Walsham has strong links to Norwich, and many people travel to Norwich for employment. The Bittern Line serves North Walsham, Norwich, Hoveton, Cromer and Sheringham and provides an alternative to car commuting. The station is well used but requires improvements to parking and access for pedestrians.
- 8.0.4 Mixed use allocations, for housing and employment, are proposed in order to provide opportunities to deliver employment development in North Walsham and provide the balance between jobs and homes that is required. In addition an extension to the Cornish Way employment area to the north-west of town is proposed to enable future development in this area. It is important to provide a range of opportunities for future employment development, as the railway bridges create access difficulties for HGVs travelling around the town which limits the options available for some potential employers. A large mixed use allocation on Norwich Road enables HGV access to Norwich and the south without the need to negotiate the low bridges.
- 8.0.5 Paston College is an important provider of jobs and education in the town and occupies two sites. Delegated planning approval has been given for relocation to a site on Station Road. The existing college sites are centrally located and offer opportunity for re-use for a mix of uses including retail in the event of relocation. The Lawns site could be partially redeveloped and is allocated as a mixed use allocation.
- 8.0.6 The Retail and Commercial Leisure Study⁽²¹⁾ identified a need for new comparison (non-food) goods shopping in the east of the district, and the designated Large Town Centre of North Walsham is the preferred location for this. Opportunities for town centre development have been limited by the size of existing units available and the historic nature of the town centre which is a Conservation Area and has one of the largest concentration of Listed Buildings in the district. As a result much of the new development has occurred on the edge of the town centre including a supermarket to the north-east and two supermarkets to the south. The Paston College Lawns site and the existing Vicarage Street car park are considered to be suitable locations that could provide opportunities for future investment in the town centre and are identified as Retail Opportunity Sites⁽²²⁾ / mixed use allocations. These also offer opportunities to improve the townscape and they could accommodate a mix of other uses as well as retail which add to the town centre mix.
- 8.0.7 A large number of potential residential allocations have been appraised, and while the

²² Vicarage Street car park was identified as a 'Town Centre opportunity site' in the North Norfolk Retail and Commercial Leisure Study

majority adjoin the existing settlement boundary they differ in their accessibility to the town centre and other facilities. It is important that new growth is well related to the town and provides convenient pedestrian links to town centre facilities in order to promote travel by non-car modes.

- 8.0.8 The scale of housebuilding proposed will lead to a requirement to expand the existing primary school sector, and the Education Authority have confirmed that, due to the location of the proposed residential allocations, expansion of Millfield Primary School is likely to be required rather than provision of a new school site.
- 8.0.9 The Open Space and Recreation Study⁽²³⁾ identified a deficiency in open space provision in the south and east of the town. Allocations should therefore include provision of public open space to meet the needs of the new development and should also ensure that areas of green space are retained to provide links to the wider countryside. The study also identified that improvements could be made to Norwich Road sports field, Trackside Park and Hadfield Road amenity area, amongst others, through introduction of other open space uses. Improvements to these areas could be made via off-site contributions in line with the Core Strategy open space standards where appropriate. Norwich Road sports field is the proposed site of the Paston College relocation and the scheme includes provision of public access to indoor sports facilities and a proposed Multi-Use Games Area.
- 8.0.10 Over many years parts of North Walsham have experienced flash floods which have resulted in internal and external flooding of properties. Applicants should therefore undertake a pre-flood risk assessment consultation (PPS25 requirement) with Anglian Water, Highways, Environment Agency, Internal Drainage Board and NNDC Environmental Health (Land Drainage Authority) to ascertain if sufficient capacity is available for surface water and sewerage disposal.
- 8.0.11 The availability of infrastructure will also influence the delivery of housing. Anglian Water has indicated that upgrades are required to the sewage treatment works and foul sewerage network before large scale growth can occur, and therefore the timing of development will be dependent on the capacity of the sewage treatment works. EDF Energy have also indicated that major works to improve substations in the east of the district and at North Walsham primary substation are required before any significant increase in energy demand in North Walsham can be met. More information is contained in Chapter 14 'Monitoring and Implementation'.
- 8.0.12 The Appropriate Assessment⁽²⁴⁾ recommends a programme of monitoring be initiated to assess impacts of development on the Broads SAC / Broadland SPA and Ramsar site from visitor disturbance.

8 Allocations for North Walsham



Map 8.1 Allocations for North Walsham

8.1 Mixed Use: Land at Norwich Road / Nursery Drive (NW01)

Description

- 8.1.1 This is a large mixed use site on the Norwich Road to the south of North Walsham. The land is in several ownerships and comprises previous employment premises to the north, fields, existing businesses and land associated with the garden centre to the south. The site is well related to the town centre and other facilities and is considered suitable for a large mixed use allocation comprising houses, employment and public open space. A comprehensive proposal for the whole site is required including provision of at least 5 hectares of serviced employment premises to replace the existing employment buildings that will be lost through redevelopment.
- 8.1.2 The site is within reasonable walking distance of the town centre although it involves having to cross the A149 by-pass, and the existing pedestrian crossing facilities may need to be improved. The Millfield primary school is within walking distance, but pedestrian crossing facilities on Norwich Road will need to be provided to improve access to it. The proposed site for the relocation of Paston College is also very close by, as is the adjacent leisure centre. The site is also well located for the railway station and there is a good level of bus service past the site, providing good opportunities for non-car based travel, although improvements to pedestrian access to the railway station should be provided to encourage increased use.
- 8.1.3 The Open Space and Recreation Study⁽²⁵⁾ identified a deficiency in provision of public open space in this part of North Walsham, and this site is considered a suitable location for new provision. The allocation therefore includes 4 hectares of new public open space which should be accessible for residents of the surrounding area as well as for residents of the new development itself. Existing mature trees and hedgerows on site should be retained where possible, and new areas of natural greenspace should also be created within the site and it is desirable for footpaths linking the site to open land to the south to be provided. Careful attention should be paid to the southern boundary of the site to soften the impact on the surrounding landscape.
- 8.1.4 There is concern that any significant provision of retail development on the site would compete with the town centre and would not be desirable. Suitable sites for new retail development in the town centre are identified elsewhere in this document and no retail development will be permitted on this site other than small scale local convenience shopping which is designed to serve the needs of the new residents.
- **8.1.5** Two points of access from Norwich Road should be provided due to the size of the allocation, one of which should preferably be a roundabout to the south of the site. Nursery Lane is a private road serving a small number of houses and the garden centre and is not considered suitable for intensification of use.

Constraints

8.1.6 Much of this allocation is a brownfield site and therefore, in line with PPS23, a study will be required identifying previous site uses and potential contaminants that might be expected in order to fully assess any risks posed. If the desktop study identifies that contamination may be a problem then a full site investigation should be completed and an appropriate remediation scheme developed.

- 8.1.7 The site lies in Water Quality Source Protection Zone 1 as identified by the Environment Agency and only clean, uncontaminated surface water should be discharged to any soakaway, watercourse or surface water sewer.
- 8.1.8 The British Pipeline Agency operate the nearby gas condensate pipeline, storage and rail head facility at Station Yard. The site is not registered against the Hazardous Substances Regulations due to the quantity of substance stored, however it is a Lower Tier CoMAH site. Planning Advice for Developments near Hazardous Installations (PADHI) should inform site layout, and more sensitive uses located away from the gas condensate facility.
- **8.1.9** A wildlife survey to assess the presence of wildlife will be required and appropriate mitigation measures included in any proposal.
- **8.1.10** There are no surface water sewers in the vicinity of the site. There are water mains and sewers crossing the site and diversion would be at the developers' expense.

Deliverability

- 8.1.11 The site is suitable and available for development. This is a large, mixed use allocation which will need to be delivered in phases. The site is in several ownerships and agents are working with all landowners to deliver a scheme. A development brief will be required for the proposed development, which will establish the broad principles of access, movement, mix of uses, layout, built form, density of development, phasing and conceptual appearance. There is a desire to retain existing uses associated with the garden centre which provide local employment and services, and retention of these should be provided for within any development brief.
- 8.1.12 A formal phasing obligation will be required as part of the grant of outline planning permission providing for the delivery of key infrastructure and services, including the provision of open space, affordable housing and serviced employment premises at appropriate stages as the development progresses. There are no known reasons why development on the site cannot be achieved within the plan period.

Policy NW01

Land at Norwich Road / Nursery Drive

Land amounting to approximately 24.5 hectares is allocated for a mixed use development of approximately 400 dwellings, 5 hectares of serviced employment premises, 4 hectares of Public Open Space and provision of car parking for the railway station. Development will be subject to compliance with adopted Core Strategy policies including on-site provision of the required proportion of affordable housing (currently 45%) and contributions towards infrastructure, services, and other community needs as required and:

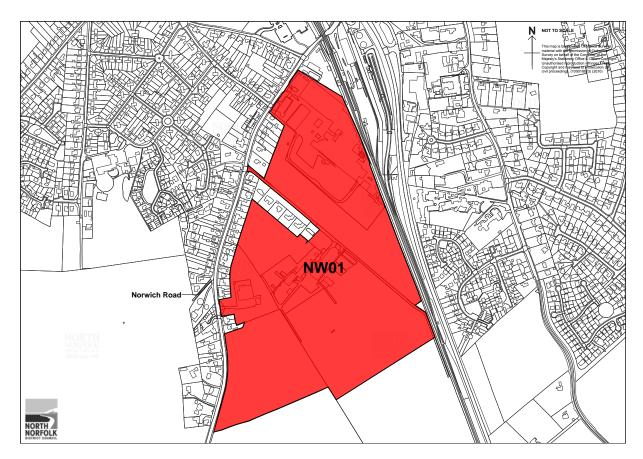
- a. The prior approval of a development brief to address access, movement, mix of uses, layout, built form, density of development, landscaping, phasing and conceptual appearance;
- b. phased provision of buildings for employment uses (Class B1, B2 and B8), the size, nature, amount and location of the units to be specified in the brief;
- c. provision of two points of vehicle access to Norwich Road;
- d. provision of improved pedestrian links to the railway station, town centre and local schools;
- e. investigation and remediation of any land contamination;
- f. development layout that complies with PADHI methodology;
- g. measures to prevent the input of hazardous substances to groundwater;
- h. archaeological investigation if required;

- i. demonstration that there is adequate capacity in electricity provision, sewage treatment works and the foul sewerage network, and that proposals have regard to water quality standards; and,
- j. prior approval of a scheme of mitigation to minimise potential impacts on the Broads SAC / Broadland SAC / Ramsar site arising as a result of increased visitor pressure, and on-going monitoring of such measures.

Retail development, other than that serving the needs of the proposed development, will not be permitted.

Site Map

The following map shows the area of land that is allocated for development.



Map 8.2 Land at Norwich Road / Nursery Drive (NW01)

8.2 Mixed Use: Land off Laundry Loke (NW25)

Description

- 8.2.1 This is a mixed use site which previously contained commercial premises and a service yard and has open land to the rear. It is surrounded by dwellings on one side and commercial buildings on the other and is located just off the A149 / B1145 junction. It is within easy walking distance of the town centre and footpaths are available along the main route.
- The front of the site was previously designated for Employment use on the Proposals Map, 8.2.2 and the employment land survey commented that it was premature to consider non-commercial use at the time of Core Strategy preparation. The commercial buildings have since been demolished and it is considered appropriate to make a mixed use allocation on the site due to its proximity to the town centre and ease of access to it. Site requirements include provision of serviced employment premises and it is anticipated that the increased value resulting from an element of residential will result in redevelopment and creation of new employment opportunities. The rear of the site is designated as Open Land Area, although it does not provide any recreational facilities and is not visible from the surrounding area. It is, however, considered important to retain some open space in this part of town to provide pockets of natural greenspace. Therefore, a mixed use allocation has been made including approximately 10 dwellings, some open space, and, provision of approximately 0.2ha of modern commercial premises to replace the existing buildings that have been lost. These modern premises should help to create employment opportunities in North Walsham.
- 8.2.3 Some scrub vegetation could be retained and hedgerow planted to the north of the site to link to the green area to the north in order to improve wildlife corridors. An initial wildlife survey⁽²⁷⁾ has been carried out and a further survey may be required to assess the presence of particular species such as breeding birds in the scrub area.
- 8.2.4 The Highway Authority has confirmed that change of use to residential would not present a negative impact upon traffic movements, when compared to the former commercial use.

Constraints

- 8.2.5 This is a brownfield site and therefore, in line with PPS23, a study will be required identifying previous site uses and potential contaminants that might be expected in order to fully assess any risks posed. If the desktop study identifies that contamination may be a problem then a full site investigation should be completed and an appropriate remediation scheme developed.
- 8.2.6 The site lies in Water Quality Outer Zone as identified by the Environment Agency and only clean, uncontaminated surface water should be discharged to any soakaway, watercourse or surface water sewer. The access road is subject to occasional surface water flooding. A scheme to satisfactorily manage surface water drainage will be required.
- 8.2.7 There are no surface water sewers in the vicinity of the site. There are water mains and sewers crossing the site and diversion would be at the developers' expense.

Deliverability

8.2.8 The site is suitable and available for development. It is in dual ownership and agents for both landowners are supporting the allocation. There are no known reasons why development on the site cannot be achieved within the plan period.

Policy NW25

Land off Laundry Loke

Land amounting to approximately 0.9 hectares is allocated for a mixed use development of approximately 10 dwellings and 0.2 hectares of serviced employment premises. Development will be subject to compliance with adopted Core Strategy policies including on-site provision of the required proportion of affordable housing (currently 45%) and contributions towards infrastructure, services, and other community needs as required and:

- a. Provision of suitable and convenient pedestrian access to the A149;
- b. on-site provision of open space in accordance with Core Strategy policy;
- c. wildlife mitigation and improvement measures;
- d. on-site provision of modern commercial premises;
- e. measures to prevent the input of hazardous substances to groundwater;
- f. investigation and remediation of any land contamination;
- g. demonstration that there is adequate capacity in electricity provision, sewage treatment works and the foul sewerage network, and that proposals have regard to water quality standards; and,
- h. prior approval of a scheme of mitigation to minimise potential impacts on the Broads SAC / Broadland SAC / Ramsar site arising as a result of increased visitor pressure, and on-going monitoring of such measures.

Site Map

The following map shows the area of land that is allocated for development.



Map 8.3 Land off Laundry Loke (NW25)

8.3 Residential: North Walsham Football Club (NW28a)

Description

- 8.3.1 This site to the west of town off Greens Road is the current location of North Walsham Football Club and contains football pitches, a club house, changing rooms and car parking. The football club is looking to re-locate to a larger site as their existing premises are not adequate to serve the town's needs, thus potentially making the site available for future development.
- **8.3.2** The site is within walking distance of the town centre and has pedestrian access to town centre facilities, and the railway station, via Queensway and Cherry Tree Lane, although in places these are narrow and below the required standard. Vehicle access should be provided to Greens Road.
- 8.3.3 Whilst the site's size could accommodate far more than the proposed number of dwellings, the amount of development is limited due to Highway Authority concerns about the ability of the surrounding road network to cope with additional traffic and the poor pedestrian facilities in the area. In particular there is a stretch of Aylsham Road that has no footpaths where pedestrians are forced to walk in the road. Additional traffic would cause increased risk to these pedestrians. Extensive land acquisition would be required from numerous landowners to improve this situation and there is little expectation of delivery. The location of residential development within the site should therefore ensure that it is well related to suitable and convenient pedestrian links into town.
- 8.3.4 Core Strategy open space standards require that development includes public open space where there is not sufficient existing provision. Relocation of the football club will leave this part of North Walsham deficient in recreational facilities and therefore significant new provision should be provided on site. The exact nature of this will be determined through discussions at the time of submission of a planning application. Landscaping should also be provided to enhance the appearance of the site.
- 8.3.5 Due to the size of the site and the limited amount of residential development expected, a large part of the site will not be required for development, as density targets for the efficient use of land should be achieved. An appropriate site layout should therefore be agreed which makes efficient use of land, relates to the surrounding area and encourages pedestrian access via suitable routes. The rest of the site should be left undeveloped. Suitable landscaping should be provided within and around the site to soften the impact of development on the surrounding landscape.

Constraints

- 8.3.6 North Walsham Football Club have used the site for several years and residential development should facilitate relocation of the football club. This residential development will not be permitted until such time as agreements for relocation of the North Walsham Football Club are in place.
- 8.3.7 The site lies in water quality source protection zone 1/2 as identified by the Environment Agency and only clean, uncontaminated surface water should be discharged to any soakaway, watercourse or surface water sewer.
- 8.3.8 This is a site of undated cropmarks and numerous Roman, medieval and post medieval finds and therefore archaeological work may be necessary prior to any development taking place.

8.3.9 There are no surface water sewers in the vicinity of the site. There are water mains crossing the site and diversion would be at the developers' expense.

Deliverability

8.3.10 The site is suitable and is in single public ownership. The landowner has indicated that the site could be made available for development. Development will be dependent on relocation of the football club to suitable alternative premises. Discussions are underway as to possible locations and a number of options are being investigated, although it is expected that development can be achieved within the plan period.

Policy NW28a

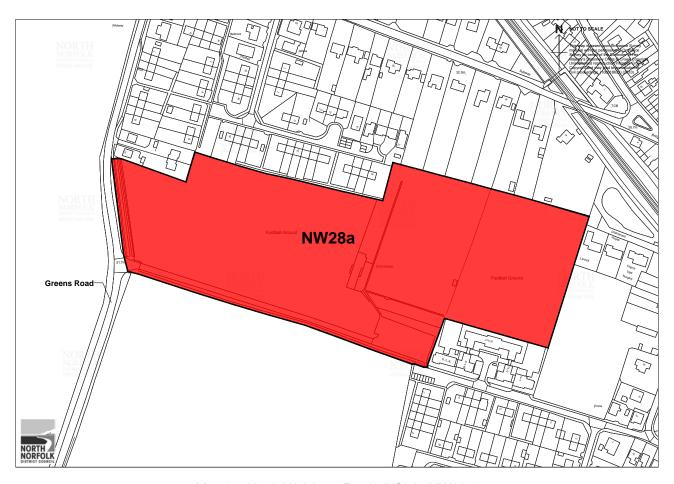
North Walsham Football Club

Land amounting to approximately 5.7 hectares to be allocated for residential development of approximately 60 - 80 dwellings. Development will be subject to compliance with adopted Core Strategy policies including on-site provision of the required proportion of affordable housing (currently 45%) and contributions towards infrastructure, services and other community needs as required and:

- a. Provision of vehicle access to Greens Road;
- b. provision of appropriate pedestrian links to Queensway and Greens Road;
- c. layout of development that makes efficient use of land, relates to the surrounding area and encourages pedestrian access via suitable routes;
- d. provision of approximately 2 hectares of public open space;
- e. prior provision of suitable alternative premises for North Walsham Football Club;
- f. development on only that part of the site required to provide the required number of dwellings and public open space;
- g. measures to prevent the input of hazardous substances to groundwater;
- h. archaeological investigation if required;
- i. demonstration that there is adequate capacity in electricity provision, sewage treatment works and the foul sewerage network, and that proposals have regard to water quality standards; and,
- j. prior approval of a scheme of mitigation to minimise potential impacts on the Broads SAC / Broadland SAC / Ramsar site arising as a result of increased visitor pressure, and on-going monitoring of such measures.

Site Map

The following map shows the area of land that is allocated for development.



Map 8.4 North Walsham Football Club (NW28a)

8.4 Mixed Use: Paston College Lawns Site (NW44)

Description

- 8.4.1 This is one of the sites currently occupied by Paston College which would become available in the event of the planned College relocation to a new site in the town. The site contains a Listed Building and part of the site is within the North Walsham Conservation Area. The site also contains a number of buildings that are of no particular architectural merit, which together with other vacant areas and a staff / student car park, have potential for redevelopment. It is important that any proposal is carefully designed in order to enhance the area, reflect its location within the Conservation Area, and protect the open setting of Scarburgh House and trees on the site.
- 8.4.2 This is a centrally located site which has easy access to the town centre. It is considered suitable for a mixed use allocation comprising approximately 30-60 dwellings, retail, commercial and community uses which can enhance the town centre. The site is not considered suitable for large scale retail development which could compete with the town centre, rather than support it.
- 8.4.3 The mix of uses will need to be determined through a development brief, and will need to be well integrated to the town centre and incorporate pedestrian links through to Market Place where possible.
- **8.4.4** The Highway Authority has no objection to the allocation subject to off-street servicing and limited car parking to serve the proposed development.

Constraints

- 8.4.5 The site lies in water quality source protection zone 1/2 as identified by the Environment Agency and only clean, uncontaminated surface water should be discharged to any soakaway, watercourse or surface water sewer.
- 8.4.6 Anglian Water have advised that any surface water discharge would be subject to heavy attenuation and that there are sewers crossing the site and diversion would be at the developers expense.

Deliverability

8.4.7 The site is owned by Paston College and redevelopment is dependent on the relocation of Paston College, for which there is a Council resolution to grant planning permission.

Policy NW44

Paston College Lawns Site

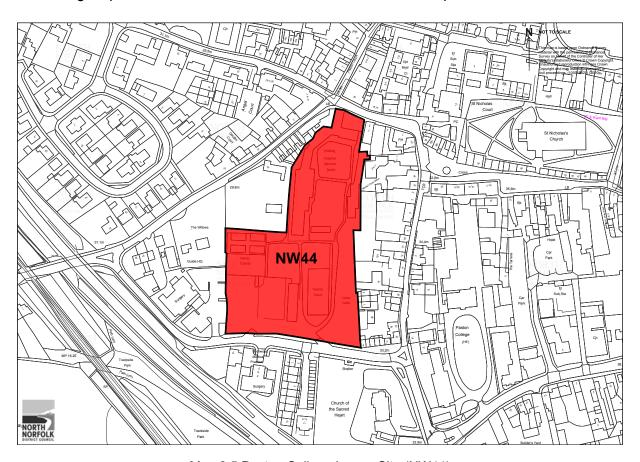
Land amounting to approximately 1.5 hectares is allocated for a mixed use development of approximately 30 - 60 dwellings, retail, commercial and community uses. Development will be subject to compliance with adopted Core Strategy policies including on-site provision of the required proportion of affordable housing (currently 45%) and contributions towards infrastructure, services, and other community needs as required and:

- a. The prior approval of a development brief to address the mix of uses, access, layout, and conceptual appearance;
- b. provision of pedestrian links to Market Place;
- c. development that is functionally well related to the town centre;

- d. off street servicing and provision of limited car parking to serve the proposed development;
- e. demonstration that there is adequate capacity in electricity provision, sewage treatment works and the foul sewerage network, and that proposals have regard to water quality standards; and,
- f. careful attention to design and layout to enhance the Conservation Area and protection of the open setting of Scarburgh House and the existing trees.

Site Map

The following map shows the area of land that is allocated for development.



Map 8.5 Paston College Lawns Site (NW44)

8.5 Employment: Land off Cornish Way (E10)

Description

- **8.5.1** This is a large greenfield site adjacent to the Cornish Way employment area to the north-west of town. Development of Cornish Way employment area is continuing and it is therefore proposed to allocate a modest extension to the Employment area to provide a continued supply of greenfield employment land over the plan period.
- 8.5.2 The site is open to the surrounding landscape and additional landscaping should be provided around the boundary of the site. There are residential properties on Lyngate Road to the north-east of the site. Development of the site should have regard to the need to protect the amenities of nearby residents and Core Strategy Policy EN13.

Constraints

8.5.3 The drainage system in Lyngate Road is near capacity and therefore any development is dependent upon improvements to the existing drainage system and possible SUDS and other attenuation. There are no surface water sewers in the vicinity of the site.

Deliverability

8.5.4 The site is in single ownership and the landowner supports the allocation. Development on the existing employment area is progressing and infrastructure has been put in place to serve the area including roads, utilities, a 0.8 hectare surface water attenuation pond and an agreed landscaping scheme has been implemented. In addition site agents have completed a detailed traffic study relating to the extension of the employment area. Now that the key infrastructure requirements are in place, the landowner expects that additional development will continue at a rate of approximately 1hectare per year.

Policy E10

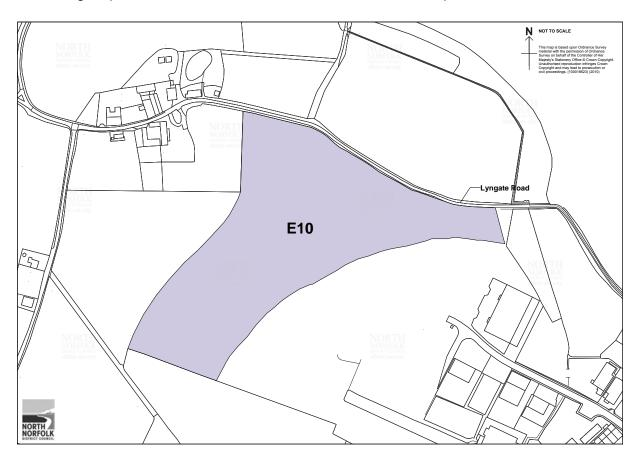
Land off Cornish Way

Land amounting to approximately 5 hectares is allocated for employment purposes. Development will be subject to compliance with adopted Core Strategy policies and:

- a. Provision of acceptable highways access;
- b. provision of additional landscaping around site boundaries; and,
- c. demonstration that there is adequate capacity in electricity provision, sewage treatment works and the foul sewerage network, and that proposals have regard to water quality standards.

Site Map

The following map shows the area of land that is allocated for development.



Map 8.6 Land off Cornish Way (E10)

8.6 Education: Paston College Relocation (ED1)

Description

- 8.6.1 This is currently a playing field for Paston College, although it is seldom used, and the proposal is to relocate the college facilities that are currently provided on two separate sites in the town to the site in order to provide modern facilities in one location. The college has investigated alternative locations in the town, including remaining on the current sites, and has concluded that a new build proposal on this site offers the best chance to improve educational opportunity for North Walsham and the District.
- 8.6.2 The site is close to the town centre, although pedestrian links should be improved, to encourage movements to and from town centre facilities. It is also close to the railway station, and a number of students travel to the college by train, making it accessible by non-car modes.
- **8.6.3** The loss of the open land area, which currently has no public access, should be compensated for by the provision of suitable new sports and recreation facilities and open space that are accessible to the public.

Constraints

8.6.4 This site lies within Water Quality Source Protection Zone 1/2 as identified by the Environment Agency and only clean, uncontaminated surface water should be discharged to any soakaway, watercourse or surface water sewer. There are no surface water sewers in the vicinity of the site.

Deliverability

8.6.5 The proposal has been the subject of a recent planning application and there is a Council resolution to grant planning permission for the relocation of Paston College to this site subject to legal agreements. The site is owned by Paston College and, subject to the availability of funding and granting of full planning permission, it is available for development.

Policy ED1

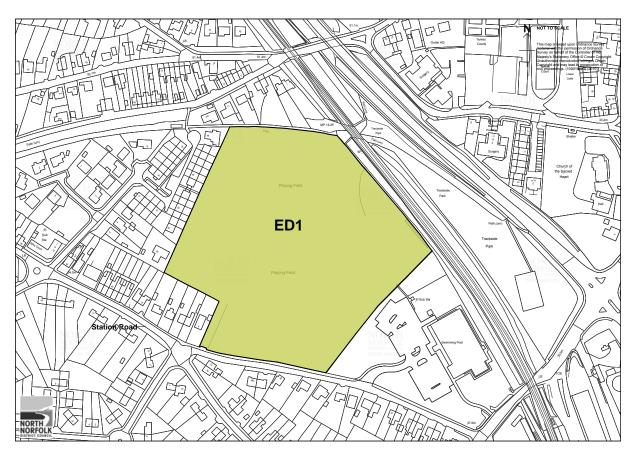
Paston College Relocation

Land amounting to approximately 3.8 hectares is allocated for educational purposes. Development will be subject to compliance with adopted Core Strategy policies and:

- a. Provision of safe vehicle access:
- b. improvements to pedestrian links to the town centre;
- c. provision of public access to proposed sports facilities;
- demonstration that there is adequate capacity in electricity provision, sewage treatment works and the foul sewerage network, and that proposals have regard to water quality standards; and,
- e. measures to prevent the input of hazardous substances to groundwater.

Site Map

The following map shows the area of land that is allocated for development.



Map 8.7 Paston College Relocation (ED1)

8.7 Retail: Vicarage Street Car Park (ROS8)

Description

- 8.7.1 The site comprises the existing Vicarage Street car park in North Walsham and is located on the edge of the town centre and is bounded by a supermarket car park, some residential units and several businesses. The site lies on the pedestrian route between the supermarket and Market Place and is allocated for a mix of retail and other uses that will help reinforce the role of the town centre, as well as improving the local townscape including the setting of nearby Listed Buildings.
- 8.7.2 While the car park provides town centre parking, it is not as well used as other car parks in the area (such as the nearby supermarket and Mundesley Road car parks which are free) and it is therefore considered that sufficient provision is available elsewhere in the area. Any proposal for redevelopment should provide off-street servicing and on-site public car parking.
- 8.7.3 It is considered that the site is suitable for a mixed use redevelopment comprising retail, commercial and community uses, approximately 20 dwellings on upper floors and re-provision of some car parking. Redevelopment could provide the opportunity to generate stronger links between the supermarket and the town centre and pedestrian links between the two should be enhanced to encourage shoppers to visit the town centre. Provision of retail should be of a scale that complements, rather than competes with, the town centre, for example by provision of medium sized units that are currently lacking in the town.

Constraints

- 8.7.4 This is a brownfield site and therefore, in line with PPS23, a study will be required identifying previous site uses and potential contaminants that might be expected in order to fully assess any risks posed. If the desktop study identifies that contamination may be a problem then a full site investigation should be completed and an appropriate remediation scheme developed.
- 8.7.5 Anglian Water have advised that any surface water discharge would be subject to heavy attenuation and that there are sewers crossing the site and diversion would be at the developers expense.

Deliverability

8.7.6 The car park is owned by North Norfolk District Council and can be made available for development. The Council will seek early preparation of a development brief to investigate the appropriate mix of uses and delivery mechanisms to bring the proposal forward. Identifying the area as a Retail Opportunity Site is part of the delivery process - Core Strategy Policy SS5 protects such sites from residential redevelopment, therefore making it available for town centre retail investment.

Policy ROS8

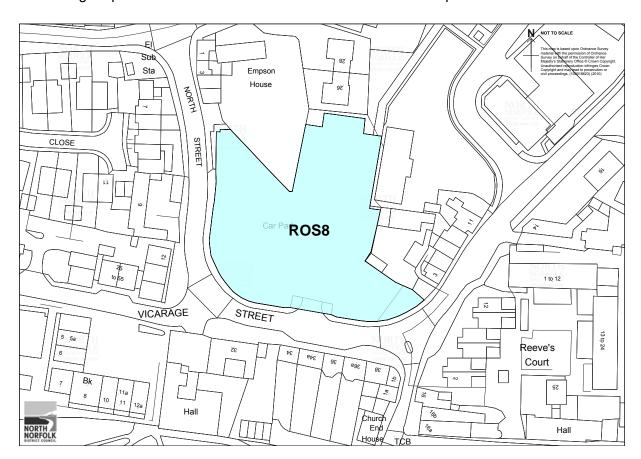
Vicarage Street Car Park

An area of 0.36 hectares is identified as a Retail Opportunity Site for mixed use retail and commercial development and approximately 20 dwellings. Development will be subject to compliance with adopted Core Strategy policy including on-site provision of the required proportion of affordable housing (currently 45%) and contributions towards infrastructure, services and other community needs as required and:

- Delivery of a mixed use scheme including retail on the ground floor frontage with elements of eating and drinking, financial and professional services and residential on the remainder of the site or on upper floors;
- b. preparation of a development brief to address the appropriate mix of uses and number and size of retail units and delivery mechanisms to bring the allocation forward;
- c. high quality development that enhances the townscape of the area and the setting of the North Walsham Conservation Area;
- d. provision of a convenient and attractive pedestrian route between the supermarket and the town centre; and,
- e. provision of off-street servicing and on site public car parking.

Site Map

The following map shows the area of land that is allocated for development.



Map 8.8 Vicarage Street Car Park (ROS8)

- 14.0.1 The successful implementation of the allocations made in this document is dependent upon the timely delivery of the infrastructure required to support it. In North Norfolk, key infrastructure constraints include poor public transport, ageing sewage disposal networks and limited treatment works capacity, energy supply, education and health provision. Local surface water drainage issues arise in a number of locations across the district.
- 14.0.2 The issues raised by infrastructure providers were taken into account in the development of the Core Strategy and were influential in determining an appropriate scale of growth in each place and when this growth may occur. Additional information has since been received, notably following the findings of the water quality Review of Consents process and the Water Framework Directive. In developing the allocations made in this Plan, the Council has identified infrastructure constraints, and the policies attached to each of the allocations identify where these will need to be addressed before development can occur.
- 14.0.3 This section summarises the current position regarding key infrastructure. Table 14.1 'Monitoring of Site Allocations' identifies the targets to be monitored on each of the allocations.

Water Supply

- 14.0.4 Anglian Water has a statutory obligation to meet the growth for North Norfolk and is working on a 25 year plan to improve water supply in Norfolk. With the exception of a small area to the south east of the district which is served by the Broads, North Norfolk's water resources are entirely dependent on the North Norfolk Coast Cromer Ridge chalk aquifer. Currently bore hole levels are about 70% full which is adequate.
- 14.0.5 To serve new development, developers make a formal request to Anglian Water for water supply to be provided to new properties and then pay the difference between the cost of the scheme and the income that Anglian Water expect to receive from water rates over a 12 year period. Anglian Water has indicated that the water supply networks have capacity available, and therefore no constraints are anticipated.
- 14.0.6 A large part of the district is in an area identified in the Environment Agency North Norfolk Catchment Abstraction Management Strategy as having no water available for further water abstraction licencing. All allocations made in this document are therefore subject to a standard requirement (Core Strategy Policy EN6) to minimise water consumption.

Foul Sewerage Networks

14.0.7 Anglian Water has indicated that there is either limited, or no, spare capacity in the foul sewerage networks for all of the main settlements. Therefore this constraint will need to be overcome before development can proceed. Typically developers will be expected to contribute to funding upgrades to the existing network or provide new network connections to Sewage Treatment Works (STWs) to adoptable standards.

Sewage Treatment Works (STWs)

- 14.0.8 While infrastructure associated with water supply and sewers can be provided and funded by developers, upgrades to STWs can only currently be provided by Anglian Water, and this work is dependent on a five-year funding cycle.
- 14.0.9 The Water Infrastructure Statement has identified several settlements where there is either limited or no capacity at existing STWs. Whilst brownfield sites may be brought forward in these areas, if the proposed flow rate is no greater than the current / previous flow rate, greenfield allocations will need to be phased so that development does not occur ahead of improvements to the STWs. Anglian Water's funding is fully committed in this Asset Management Plan, and therefore 2015 is the earliest that any improvements can be made in the area.
- 14.0.10 Development in particular locations will therefore need to be phased until the sewage treatment works are upgraded. Anglian Water has indicated that the low levels of development in the Service Villages would not cause concern except for at Blakeney, Corpusty, Roughton and Walsingham.
- 14.0.11 Anglian Water has indicated the timescale at which they would be able to do the necessary upgrading works and these are an important constraint to development in the early years of the plan period. The improvement works are dependent on sufficient funding and Anglian Water's priority listing of works in the Anglian region.
- 14.0.12 There could be severe consequences for nature conservation sites downstream of development if sufficient infrastructure is not in place, and there is particular concern about development proposed in areas that ultimately discharge their treated foul water into the Wensum / Broads system. The consent limits are set to ensure the required water quality standards can be achieved. In particular the Water Framework Directive will impose certain standards of water quality which may mean that improvements are needed to existing STWs consents even if no extra flows from development growth are received. Anglian Water will need to include these works in their funding programme as necessary.

Drainage

- 14.0.13 Some areas of North Norfolk suffer from poor drainage, however this is generally on a small scale. There is opportunity to address this through provision of Sustainable Urban Drainage Systems (SUDS) in new development, however these are not appropriate in all geological conditions. Run-off of surface water is a particular problem in relation to the soft cliffs along the North Norfolk coast which can add to coastal erosion problems, therefore development must demonstrate that changes in surface water drainage created by development does not exacerbate erosion.
- **14.0.14** Where the Council is aware of specific localised surfaced water flooding, this is referred to in the policies relating to that particular site.

Energy Provision

14.0.15 Many areas of North Norfolk are without mains gas which leads to reliance on oil and electricity, creating issues of fuel poverty in some parts of the district. This is despite Bacton Gas Terminal, which imports a significant proportion of the UK's gas, being located in the district. Existing and proposed off-shore wind farms in Norfolk will not necessarily feed

directly into local energy supply. EDF Energy is the electricity supplier for North Norfolk and the area is fed from three distinct parts of the EDF distribution network which have particular issues as follows:

- 14.0.16 The west of the district is supplied from a major grid substation at Hempton, near Fakenham, which is approaching maximum capacity. However, there is sufficient capacity at the primary substation at Fakenham to meet predicted residential expansion in Fakenham and the immediate area. Any significant development of the former Sculthorpe Airbase, e.g. Tattersett Business Park, will require the replacement of the transformers at the Coxford Primary Substation. Development in Wells-next-the-Sea will require works to the Primary Substation at Egmere.
- **14.0.17** The central area of the district is supplied from a major grid substation near Cawston (in the Broadland District Council area). There are no issues regarding the capacity available, however works will be required to the Cromer Primary Substation before the existing capacity can be utilised to serve new development in Cromer.
- 14.0.18 The eastern part of the district is supplied from the Cawston substation and another at Thorpe in Norwich. At times of peak load these circuits are operating very close to their maximum capacity and major reinforcement works would be required to these stations, and also to the Scarborough Hill switching station near North Walsham, to meet any significant growth in the area which includes the main settlements of Hoveton, North Walsham, Stalham, and Service Villages of Ludham, Catfield and Horning. This project would involve a multi-million pound investment and would take at least three to four years to implement. In addition, before any significant increase in electricity demand in North Walsham itself can be met, further works at the North Walsham primary substation are also required.
- **14.0.19** The electricity capacity which was released by the closure of HL Foods in North Walsham has recently been utilised by the expansion of other businesses in the town and is no longer available to be used at this site.
- 14.0.20 The relatively low levels of growth proposed in the villages can be accommodated within existing capacity unless there is a significant cumulative effect. However, capacity problems need to be addressed before growth can occur in Cromer, Stalham, Wells-next-the-Sea and, in particular, North Walsham. EDF Energy have indicated that the works required at Cromer and Wells-next-the-Sea would take about 12 to 18 months from instruction, however the works required at North Walsham will take approximately three to four years. EDF Energy do not carry out the upgrades required until they are certain that development will occur, therefore in all events developers should contact EDF Energy directly at the earliest possible opportunity to determine the capacity available and the lead in time for any works required.
- 14.0.21 While electricity demands from residential development are relatively easy to assess, this is not the case with employment areas as electricity demand can vary widely depending on the nature of the businesses which may choose to locate there. Therefore EDF Energy cannot give assurance that there will be sufficient power available for employment areas without having specific details of the nature and size of the businesses and sufficient lead in time. Therefore businesses interested in occupying employment land should also contact EDF Energy directly at the earliest possible opportunity to determine the capacity available and the lead in time for any works required.
- 14.0.22 In light of these constraints, and in light of Government targets for zero carbon development, on-site renewable sources of energy are encouraged for all developments, especially those in areas with substation capacity issues (see Core Strategy Policy EN6 'Sustainable construction and energy efficiency').

Education

- Norfolk County Council is the local education authority and is currently reviewing education provision in the district, based on revised pupil forecasts. High Schools serving the area are in Aylsham, Cromer, Fakenham (including sixth form centre), Hoveton, North Walsham (including separate post 16 college), Reepham, Sheringham (including sixth form centre), Stalham and Wells-next-the-Sea. The number of primary school aged children in the area has been steadily declining and this fall in pupil numbers is now beginning to impact on local secondary schools. However, the decline in primary pupil numbers now appears to be stabilising. The Education Authority has indicated that the pupils emerging from the levels of housing proposed in the Service Villages could be accommodated within existing provision, however in some of the towns there may be problems with lack of capacity. Particular problems identified by the Education Authority are listed below, however, pupil number forecasts change over time and do not extend beyond 2012 as such the combined impact of new housing and declining pupil numbers cannot be accurately quantified and will need to be kept under regular review.
- 14.0.24 Cromer: All three schools are located on the same campus and expansion would be extremely difficult as the site and playing fields fall below DfES recommended size standards. High school pupil numbers are predicted to steadily decline which could create additional surplus spaces, however the number of primary aged pupils is predicted to increase. Given the restricted nature of the sites, there is a risk that the additional pupils emerging from new housing may not be able to be accommodated through an expansion of the existing schools, and an additional site might need to be identified to ensure there is long term flexibility to deliver additional local school places if required (see proposed allocation ED2).
- **14.0.25 Fakenham**: A housing allocation of 800-900 dwellings would generate sufficient pupils to support a new 210 space primary school and a site for this should be identified, however a review of school provision in Fakenham would be required in order to establish whether a new school is needed. High school pupil numbers are forecast to decline which may create spare capacity, and small scale expansion at the high school should also be achievable (see proposed allocation F01).
- 14.0.26 Holt: Holt is served by Sheringham High School and new development in Holt would lead to additional places being required at Sheringham High School. This is currently at capacity and operates from a restricted site and the playing fields already fall below DfES guidelines, meaning that there may be significant difficulties in accommodating additional pupils. High school pupil numbers are predicted to decline slightly which could create some additional capacity, however the combined effect of housing at Holt and Sheringham will place the high school under pressure and expansion of the school playing fields may be necessary. There is spare capacity at Holt Primary School and some limited capacity for further expansion in situ.
- **14.0.27 Hoveton**: Allocations in the Greater Norwich / Broadland District Council LDF will also be within the Broadland High School catchment area, however pupil numbers in this area are declining and there is some scope for expansion of the existing sites, so it should be achievable to accommodate pupils generated from the proposed levels of housing.
- 14.0.28 North Walsham: The high school site is restricted and landlocked which would make future expansion in situ difficult, however there is some spare capacity at the high school and pupil numbers are forecast to decline. There is some scope to expand Millfield Primary School in situ to accommodate the additional pupils, however pupil numbers will need to be closely monitored and an additional school site identified to ensure additional school places can be delivered if required (see proposed allocations NW01, NW04-07 and NW30).
- **14.0.29 Sheringham**: Sheringham High School, Woodfields Special School and Sheringham Primary

School share a site which is restricted and expansion in situ would be very difficult. Primary and high school numbers are predicted to decline slightly up to 2012 which could create additional capacity, however the combined effects of housing in Holt and Sheringham will place the high school under pressure. Declining pupil numbers may provide sufficient flexibility to meet this need, however the impact beyond 2012 is not known. Pupil numbers at the primary and high school will need to be closely monitored and if high numbers do emerge from new housing, expansion of the school playing fields may be necessary.

- **14.0.30 Stalham**: It is anticipated that pupils from the housing proposed could be accommodated within existing provision, however limited expansion and adaptations could be required at the high school and infants school.
- **14.0.31 Wells-next-the-Sea**: There is spare capacity at the high school and primary school and pupils generated from the housing proposed could be easily accommodated within existing school provision.

NHS Norfolk

- 14.0.32 NHS Norfolk is responsible for the commissioning of health services in North Norfolk and has recently approved its 5 year strategic plan for the provision of health services throughout Norfolk. There are some 15 GP practices in North Norfolk as well as 14 NHS dental practices. Intermediate care facilities are located in North Walsham and Fakenham. A review of dental capacity throughout Norfolk is currently underway and additional capacity is being commissioned in Cromer, Holt / Burnham Market/Wells-next-the-Sea, Fakenham and Hoveton / Wroxham. The commissioning currently being undertaken is based on existing population requirements and will need to be increased in future to cope with further development. The levels of housing proposed in the Service Villages could, in general, be accommodated within existing provision for these villages. However, there may be capacity problems in some of the principal and secondary settlements with the levels of housing proposed.
- 14.0.33 Cromer: The existing GP facilities are already over capacity and would not be able to accommodate any additional patients NHS Norfolk is currently looking at options with the practice but additional capacity would have to be provided to cope with the proposed level of housing growth. There is currently some NHS dental capacity and NHS Norfolk is commissioning additional activity.
- **14.0.34 Fakenham:** The housing allocation proposed would exceed current GP capacity. However, plans are already in hand to provide new GP facilities in the town which would have sufficient capacity for the proposed growth. Fakenham acts as a hub for the local area as far as people seeking dental treatment is concerned so capacity is being commissioned here even though the provision per head is above the Norfolk average.
- **14.0.35 Holt:** The existing GP facilities are adequate for the proposed level of housing growth. However, there is currently no NHS dental provision in Holt. Activity is currently being commissioned in Holt / Burnham Market / Wells-next-the-Sea.
- 14.0.36 Hoveton: The existing GP facilities are adequate for the proposed level of housing growth. However, it is recognised that there will also be growth in the area relating to the Greater Norwich Development Partnership area. NHS Norfolk is currently reviewing capacity in that area and planning for additional infrastructure that may be required in the neighbouring district. There is currently no NHS dental provision in Hoveton / Wroxham, although NHS

Norfolk is planning to commission activity in the locality later in 2009/10. Once again, this will not be sufficient for the new developments here and in the neighbouring areas and additional capacity will be required.

- 14.0.37 North Walsham: NHS Norfolk is currently looking at the re-provision of the existing intermediate care facilities and this will take account of the proposed growth. However, the physical capacity of GP facilities to accommodate expansion is very limited and some additional capacity will be necessary. North Walsham has 4 NHS dental practices and a reasonable provision for the current population. One newly commissioned practice only opened in March 2009. Additional service capacity will be required, although the physical capacity is likely to be sufficient.
- 14.0.38 Sheringham: The existing primary care facilities have recently been upgraded and expanded and are sufficient to accommodate the planned, limited growth in and around the town. A dental suite is available in the health centre, but additional service capacity may be required. The NHS dentist practice in Sheringham has sufficient capacity for the existing population so, with limited growth planned, dental capacity should be satisfactory.
- **14.0.39 Stalham:** The existing GP facilities have some physical capacity to accommodate the proposed growth, but this would have to be reviews and some expansion of capacity might be necessary. The same applies to NHS dentistry capacity.
- **14.0.40 Wells:** Although the proposed growth is relatively limited, the existing GP facilities are already at their limit so some expansion of capacity will be necessary. There is some existing NHS dentistry available, but further activity is currently being commissioned in Holt / Burnham Market / Wells-next-the-Sea.

Monitoring

- 14.0.41 The monitoring and review of the effectiveness of Local Development Documents (LDDs) are key aspects of the new planning system, and should be undertaken on a continuous basis. By identifying appropriate indicators and targets, the effectiveness of policies and proposals can be monitored. The results of such monitoring will then identify which policies and implementation measures are succeeding, and which need revising or replacing because they are not achieving the intended effect. The allocations in this document are intended to achieve the stated objectives of the Core Strategy. Many aspects of the Core Strategy therefore depend upon the successful implementation of these allocations. It is important, therefore, to monitor their implementation and evaluate their effectiveness.
- 14.0.42 An Annual Monitoring Report is produced in December each year and this is the main record of monitoring information. Progress on the implementation of the allocations will need to be reviewed in order for the Council (and where necessary its partners) to respond by either taking action to secure or encourage their implementation, or to revise Local Development Documents, as appropriate. The need to intervene, or otherwise, will be kept under regular review.
- 14.0.43 All of the allocations made in this Plan will first need to secure planning permission, a number will require the prior approval of development briefs, and some will be dependant upon the provision of additional facilities or infrastructure. These factors have been taken into account in setting the performance indicators for each site. Where dates specify that development may need to be delayed, the dates specified are the latest dates, and earlier delivery will be permitted where this is possible.
- **14.0.44** The Core Strategy includes a set of adopted monitoring targets, many of which are directly

applicable to individual development sites. The following table (Table 14.1) shows a summary of the allocations made, monitoring criteria (indicators), delivery targets, source of the target, and responsibility for implementation.

- **14.0.45** Additional areas that may require monitoring include:
 - Capacity of infrastructure in settlements; and
 - capacity of schools and their ability to accommodate children arising from the development proposed, particularly in Cromer where a site for future school expansion is allocated.
- In addition, the Appropriate Assessment⁽⁶¹⁾ identified a number of mechanisms by which new development could impact on European Wildlife Sites and specified measures to ensure that any actual adverse effect is avoided. These include a monitoring programme to assess a baseline and therefore identify any change in visitation / disturbance impact on designated sites as a result of additional development. Whilst in most cases it is not considered that an adverse effect on the integrity of the site's interests is likely as a result of the allocations, the monitoring is recommended due to the uncertain behaviour of future residents. This should enable a quick response to any impacts that have the potential to lead to an adverse effect on the integrity of international sites. The Appropriate Assessment recommends that monitoring programmes should be developed for:
 - The North Norfolk Coast sites;
 - The Broads / Broadland sites:
 - Great Yarmouth North Denes; and
 - Winterton-Horsey.
- **14.0.47** This is relevant for allocations in all selected settlements except for Aldborough, Bacton, Mundesley, Overstrand and Roughton.
- 14.0.48 The Council is committed to working in partnership with Natural England and adjoining authorities whose growth will also increase recreational and visitor pressure on these areas. The Council will publish further work on this matter.
 - The Appropriate Assessment notes that early provision of open space associated with new developments, or improvements to existing provision, will have some effect on limiting additional pressure on designated sites (especially with regard to day-to-day use for dog walking and other activities) and should be sought in all cases. Core Strategy policy requires the provision of public open space in all schemes of 10 or more dwellings and this should be provided early in the development of a site to establish its use among residents and ensure that this limiting effect on designated sites is realised. It is therefore important to monitor provision to ensure that it is provided in a timely and appropriate manner.
- 14.0.49 New development also has the potential to affect water quality through discharge of increased nutrient levels. The Appropriate Assessment identified that further consideration and possible assessment of water quality information arising from ongoing or commissioned studies will be required to fully assess possible impacts on water quality in the catchment of international sites. The Council has produced a Water Infrastructure Statement (March 2010) which identifies particular constraints and relevant site policies requiring prior demonstration of adequate capacity before development can proceed.

Monitoring of Site Allocations

14.0.50 The table below sets out key requirements and targets to be monitored and achieved for each proposed allocation.

Settlement / Site Details	Key Requirements	Performance Indicator and (Policy Source)	Responsible Agency
STANDARD MONITORING (ON ALL RESIDENTIAL SITES		
All allocations incorporating residential development of sufficient size to trigger Core Strategy policy requirements.	To complete the specified number of dwellings for each site within 15 years of Plan adoption.	Number of dwellings completed each year and reasons for under provision assessed against latest housing trajectory. (Core Strategy SS3)	Private sector developers, Housing Associations, infrastructure providers and Planning Authority.
	To complete 45% of dwellings as affordable in Principal and Secondary Settlements, 50% in Service Villages.	Proportion of affordable dwellings built on each scheme and reason for any shortfall. (Core Strategy policy H02)	
	To complete 20% of dwellings to lifetime homes standard.	Proportion of Lifetime Homes properties built and reasons for any shortfall. (Core Strategy policy H01)	
	To ensure 40% of all dwellings built contain two bedroom or less.	Proportion of one and two bedroom properties and reason for any shortfall. (Core Strategy HO1)	
	To ensure dwellings achieve a three star rating under the Code for Sustainable Homes rising to four star by 2013.	Number of dwellings not reaching required sustainable construction standards and reasons why. (Core Strategy policy EN6)	
	Ensure that 10% of energy needs of development are generated on site.	Number of sites not reaching required renewable energy targets and reasons why (Core Strategy EN7).	
	Ensure that land is developed in an efficient way.	Number of sites not achieving the require density targets and reasons why.	
	Monitor capacity at WwTW and schedule of upgrades to sewage treatment works and foul sewerage network.		
	Monitor the water quality status of watercourses.		
SPECIFIC ADDITIONAL MO	NITORING ON SELECTED SI	TES	

Settlement / Site Details	Key Requirements Performance Indicator and (Policy Source)		Responsible Agency
Cromer			
All residential allocations – C01,C04,C07/08,C14,C17	Compliance with standard Monitoring Targets for residential allocations.	Standard Performance Indicators.	Private sector developers and Housing Associations.
	To protect the condition of Natura 2000 sites.	Prior approval of a programme of monitoring to assess impacts of development on the North Norfolk coast sites, with appropriate management responses if adverse impacts of visitation are determined.	NNDC,adjacent Authorities, Natural England and site owners/managers.
	Upgrades of Cromer Sewage Treatment Works.	Between 2011-16	Anglian Water
ROS3 – Retail opportunity site			
ROS4 – Retail opportunity site			
Fakenham			
All residential allocations – F01,F05/13	Compliance with standard Monitoring Targets for residential allocations.	Standard Performance Indicators.	Private sector developers and Housing Associations.
	To protect the condition of Natura 2000 sites.	Prior approval of a programme of monitoring to assess impacts of development on the North Norfolk coast sites, with appropriate management responses if adverse impacts of visitation are determined.	NNDC, adjacent Authorities, Natural England and site owners/managers.
	Upgrades of Fakenham Sewage Treatment Works.	Between 2011 -16. Likely to be required by 2016 depending on rates of development elsewhere in Fakenham.	Anglian Water
ROS06/07- Retail opportunity site			
Holt			
All residential allocations – H09,H15	Compliance with standard Monitoring Targets for residential allocations.	Standard Performance Indicators.	Private sector developers and Housing Associations.
	To protect the condition of Natura 2000 sites.	Prior approval of a programme of monitoring to assess impacts	NNDC, adjacent Authorities, Natural

Settlement / Site Details	Key Requirements	Performance Indicator and (Policy Source)	Responsible Agency	
		of development on the North Norfolk coast sites, with appropriate management responses if adverse impacts of visitation are determined.	England and site owners/managers.	
CP10- Proposed Car Park				
Hoveton				
HOV03	Compliance with standard Monitoring Targets for residential allocations.	Standard Performance Indicators.	Private sector developers and Housing Associations.	
North Walsham				
All residential allocations – NW01,NW24,NW28a,NW44	Compliance with standard Monitoring Targets for residential allocations.		Private sector developers and Housing Associations.	
ROS8 – Vicarage Street car park				
E10 - 5ha (13 acres) employment				
ED1 - Education				
Sheringham				
All residential allocations – SH04,SH05, SH06, SH14	Compliance with standard Monitoring Targets for residential allocations.	Standard Performance Indicators.	Private sector developers and Housing Associations.	
	To protect the condition of Natura 2000 sites.	Prior approval of a programme of monitoring to assess impacts of development on the North Norfolk coast sites, with appropriate management responses if adverse impacts of visitation are determined.	NNDC, adjacent Authorities, Natural England and site owners/managers.	
	Upgrades of Cromer Sewage Treatment Works.	Between 2011 -16	Anglian Water	
ROS5 - Retail Opportunity site				
Stalham				
ST01	Compliance with standard Monitoring Targets for residential allocations.	Standard Performance Indicators.	Private sector developers and	

Settlement / Site Details	Key Requirements	Performance Indicator and (Policy Source)	Responsible Agency
			Housing Associations.
Wells-next-the-Sea			
W01	Compliance with standard Monitoring Targets for residential allocations.	Standard Performance Indicators.	
	To protect the condition of Natura 2000 sites.	Prior approval of a programme of monitoring to assess impacts of development on the North Norfolk coast sites, with appropriate management responses if adverse impacts of visitation are determined.	
CP2 - Car Park			
All Service Village Allocations	Compliance with standard Monitoring Targets for residential allocations.	Standard Performance Indicators.	Private sector developers and Housing Associations

Table 14.1 Monitoring of Site Allocations

Glossary A

Appendix A Glossary

Adoption - prior to the document being used for decision making by Planning Officers it must be 'adopted' by the council through its democratic representatives (councillors).

Affordable Housing - non-market housing, provided to those whose needs are not met by the market for example homeless persons and key workers. It can include social-rented housing and intermediate housing. Affordable housing should:

- meet the needs of eligible households, including availability at low enough cost for them to afford, determined with regard to local incomes and local house prices; and
- include provision for the home to remain at an affordable price for future eligible households, or
 if these restrictions are lifted, for the subsidy to be recycled for additional affordable housing
 provision.

Allocation - an identified area of land that it is intended to be developed for a specific type of new development.

Annual Monitoring Report(AMR) - a report produced at the end of each year assessing the Council's progress and the extent to which policies in Local Development Documents are being successfully implemented.

AONB - Area of Outstanding Natural Beauty, a national designation intended to protect areas of significant landscape importance.

Appropriate Assessment - is required for a plan or project which, either alone or in combination with other plans or projects, is likely to have a significant effect on the integrity of a European Protected wildlife site under the *Habitats Directive* and the *Conservation (Natural Habitats &c.) Regulations* 1994.

Biodiversity - the whole variety of life encompassing all genetics, species and ecosystem variations, including plants and animals.

Brownfield Land - previously developed land that is or was occupied by a permanent structure, including the curtilage of the developed land and any associated fixed-surface infrastructure. The definition includes defence buildings but excludes land that has been occupied by agricultural or forestry buildings and private residential gardens, parks and allotments which have not been previously developed. A detailed definition can be found in Planning Policy Statement 3: Housing.

Coastal Erosion Constraint Area - a band of land between the shore and the 100 year erosion line from the Shoreline Management Plan where new developments are limited.

Conservation Area - an area of special architectural and / or historic interest that deserves preservation or enhancement of its character or appearance.

Constraint - a limiting factor that affects the likelihood of development, such as an environmental designation.

Contaminated Land - land that has been polluted or harmed in some way making it unfit for safe development unless cleaned.

Consultation - informal engagement with specific and general consultees.

Consultation Statement - shows how the community were involved in the preparation of the Site Allocations Development Plan Document and discusses the main issues raised and how they were addressed.

Glossary A

Core Strategy - sets out the long-term spatial vision and spatial objectives for the District and the strategic policies and proposals to deliver that vision.

Designations - are existing large areas, which share common characteristics, and are subject to specific policies in the Core Strategy which manage the types of development that may be permitted. Unlike allocated sites the Council is not promoting a specific development in these areas but may allow development if it complies with the adopted policies.

Developer's Contribution - legal agreements between a planning authority and a developer to ensure that certain extra works related to a development are undertaken. For example, the provision of highways. Sometimes called "Section 106" agreements.

Development - development is defined under the 1990 Town and Country Planning Act as "the carrying out of building, engineering, mining or other operation in, on, over or under land, or the making of any material change in the use of any building or other land". Not all development requires planning permission.

Development Brief - a document that outlines detailed planning requirements for the development of a site. It is subject to public consultation prior to publication.

Development Plan - this consists of Regional Spatial Strategies and Development Plan Documents contained within the Local Development Framework including the Core Strategy. Together these make up the policies taken into account when determining planning applications.

Development Plan Documents (DPDs) - these are prepared by the relevant plan-making authority. They are planning documents subject to independent examination. There is a right for those making representations to be heard at an independent examination.

Disability Discrimination Act - 1995 Act which aims to end the discrimination that many disabled people face.

Dormitory Settlements - Somewhere where people live and commute elsewhere for employment.

Dwellings - Individual units or units within a building which provide a residential home.

East of England Plan - the Regional Spatial Strategy prepared by the East of England Regional Assembly which set out policies for the future of the region to 2021.

Employment Land - Land specifically identified and reserved for particular categories of employment generating development.

Evidence Library - Library of all the relevant documents associated with the Site Specific Proposals (Site Allocations) accessed through the NNDC web pages and made available to the Examining Inspector.

Examination - an opportunity for comments on submitted documents to be considered by an independent inspector appointed by the Government. The purpose of the Examination is to consider if the development plan is 'sound', i.e. it 'shows good judgement' and 'is able to be trusted'.

Exception Sites - parcels of land which are not allocated for development but may be developed exclusively for affordable housing subject to planning permission under the policies of the Core Strategy.

Flood Risk Zones -

• **Zone 1 Low Probability** - this zone comprises land assessed as having a less than 1 in 1000 chance of river and sea flooding in any year (<0.1%)

A Glossary

- Zone 2 Medium Probability this zone comprises land assessed as having between a 1 in 100 and 1 in 1000 chance of river flooding (1% 0.1%) and between a 1 in 200 and 1 in 1000 chance of sea flooding (0.5% 0.1%) in any year
- Zone 3a High Probability this zone comprises land assessed as having a 1 in 100 or greater chance of river flooding (>1%) and a 1 in 200 or greater chance of flooding from the sea (>0.5%) in any year
- Zone 3b The Functional Floodplain this zone comprises land where water has to flow or be stored in times of flood

Greenfield Land - land (or a defined site) usually farmland, that has not previously been developed.

Highway Authority - a local authority (County Council or Unitary Authority) with the responsibility of planning and maintaining the highways network (excepting trunk roads and motorways) and transportation within their areas.

Implementation - carrying out the proposed actions to required standards that are set out in the plan.

Independent Examination - an examination held in public by a Government appointed Inspector from the Planning Inspectorate.

Infrastructure - key services necessary for development to take place, for example, roads, electricity, sewerage, water, education and health facilities.

Infill Development - developments which are not allocated sites but are permissible under the designations and policies set out in the Core Strategy.

Justified - the decisions in the document should be justified, having sought the participation of the local community and others having an interest in the area and the choices made in the plan having been backed up by facts/research.

Landscape Character - a distinct pattern or a consistent combination of elements in the landscape of an area.

Listed Building - a building mentioned in statutory lists as being of special architectural or historic interest. There are different grades of listing to indicate relative interest.

Local Development Framework (LDF) - this includes a portfolio of Local Development Documents that provide a framework for delivering the spatial planning strategy for the area. It also contains a number of other documents, including the Annual Monitoring Report, and any 'saved' plans that affect the area.

Lower Tier COMAH Site - Control of Major Accident Hazards Regulations 1999 applies to establishments where specified quantities of dangerous substances are present, or likely to be present.

Major Hazard Zones - These zones are generated by the Health and Safety Executive, based on risk assessments carried out by its specialists for major hazard site or pipelines.

Mitigation - actions necessary to be implemented to ensure that any negative impacts of development are minimised.

Monitoring (and review) - the process of measuring (in terms of quantity and quality), the changes in conditions and trends, impact of policies, performance of the plan against its objectives and targets, and progress in delivering outputs.

National Planning Guidance - the Local Development Framework is directed by 'The Town and Country Planning (Local Development) (England) Regulations 2004' and the subsequent 2008 amendments. These set out the requirements and the overall process of the publication of

Glossary A

Supplementary and Development Plan Documents. In conjunction with this Planning Policy Guidance Notes (PPGs) and their replacements Planning Policy Statements (PPSs) are prepared by the government to explain statutory provisions and provide guidance to local authorities and others on planning policy and the operation of the planning system.

Needs - the necessary requirements of the public, which may be less or different than their demands.

North Norfolk Catchment Abstraction Management Strategy - is an Environment Agency document which investigates the competing issues for the water resource in the area. It assesses availability and the balance between environmental needs and the needs of people.

North Norfolk Community Partnership - formed in 2002, it brings together decision-makers and service deliverers in North Norfolk to "promote or improve the economic, social and environmental well-being of the area and contribute to the achievement of sustainable development in the region". Produced the Community Strategy in 2004 and the Sustainable Community Strategy in 2008.

North Norfolk Open Space and Recreation Study - was carried out in 2005 to provide guidance on the provision of open space standards, advise the management of sports facilities, enable prioritising of resources and funding and to inform the review of the Local Plan.

Open Land Areas - areas of open space which make an important contribution to the appearance or opportunities for informal recreation in an area.

PADHI - HSE Planning Advice for Developments near Hazardous Installations is the name given to the methodology and software decision support tool developed and used by the HSE. It is used to give advice on proposed developments near hazardous installations.

Preferred Options - the Preferred Options consultation for the Site Specific Proposals (Site Allocations) was carried out in 2006 (and in 2008 for Coastal Service Villages). It highlighted sites which were considered to be the most appropriate for meeting the development needs and delivering the aims and objectives of the Core Strategy. It compared the sites and allowed an opportunity for anyone who would be affected by the allocations to have their say before the council considered them further.

Participation - wide formal engagement with the community.

Planning Condition - a written condition in a planning permission that requires the development in some way to achieve a stated purpose.

Planning Obligation (and agreement) - legal agreements between a planning authority and a developer to ensure that certain extra works related to a development are undertaken. For example, the provision of highways. Sometimes called "Section 106" agreements.

PPG & PPS - Planning Policy Guidance Note & Planning Policy Statement. National planning guidance issued by the government.

Primary Shopping Area - a defined designated area within towns as indicated on the Proposals Map focusing on a broad range of shopping, commercial cultural and other uses as directed by Core Strategy Policy SS5.

Principal Settlement - Cromer, Holt, Fakenham and North Walsham - where the majority of the new commercial and residential development will take place.

Proposal - a positive worded policy of the Council that proposes a course of action or an allocation of land for a particular use or development.

Proposals Map - the Proposals Map illustrates all policies contained in DPDs, together with any saved policies. It is updated each time a DPD is adopted.

A Glossary

Ramsar Site - an international designation to protect areas that act as vital habitats for birds.

Regional Planning Framework - The regional plan prepared by the East of England Regional Assembly which set out policies for the future of the region to 2021. See also **East of England Plan**

Representations - comments made on consultation documents.

Retail Opportunity Site - a parcel of land which when developed will be principally for retail development and where other types of proposal will be resisted by the council.

Secondary Settlement - Hoveton, Sheringham, Stalham and Wells-next-the-Sea in which a more limited amount of additional development will be accommodated.

Service Villages - designated villages which provide basic essential services and facilities beyond their boundaries to residents in surrounding villages in the countryside area.

SFRA - Strategic Flood Risk Assessment investigates what may flood, how, where, when, how often and to what extent.

Site Allocations - allocations of sites for specific or mixed uses of development. Policies will identify any specific requirements for individual proposals. The name previously given to the Site Allocations Development Plan Document was 'Site Specific Proposals'.

Site Specific Policies - Policies associated with allocations of land which new developments will be subject to when planning permission is sought.

Site Specific Proposals - allocations of sites for specific or mixed uses of development. Policies will identify any specific requirements for individual proposals.

Special Areas of Conservation (SAC) - protected sites designated under the EC Habitats Directive to conserve specific habitats and species which are considered to be most in need of conservation.

Special Protection Areas (SPA) - protected sites designated under the EC Habitats Directive to conserve specific habitats and species which are considered to be most in need of conservation.

SSSI - Sites of Special Scientific Interest protected by law.

Statutory - required by law (statute), usually through an Act of Parliament.

Strategic Housing Land Availability Assessment (SHLAA) - a survey of all possible sites for potential housing development.

SUDS - Sustainable Drainage Systems.

Submission stage - when the Council formally hands in documents to the Government for their assessment.

Sustainability Appraisal (SA) - a tool for appraising policies and sites to ensure they reflect sustainable development objectives (i.e. social, environmental and economic factors).

Sustainable Community Strategy - is a strategy for North Norfolk which promotes the economic, environmental and social wellbeing of the area. It co-ordinates the actions of local public, private, voluntary and community sectors.

Sustainable Development - a widely used definition drawn up by the World Commission on Environment and Development in 1987: "Development that meets the needs of the present without compromising the ability of future generations to meet their own needs."

Glossary A

The government has set out four aims for sustainable development in its strategy A Better Quality of Life, a Strategy for Sustainable Development in the UK.

The four aims, to be achieved simultaneously, are:

- social progress which recognises the needs of everyone
- effective protection of the environment
- prudent use of natural resources
- maintenance of high and stable levels of economic growth and employment.

Windfall Site - a housing site which is not allocated in a DPD or identified in a housing capacity study.

A Glossary

www.northnorfolk.org