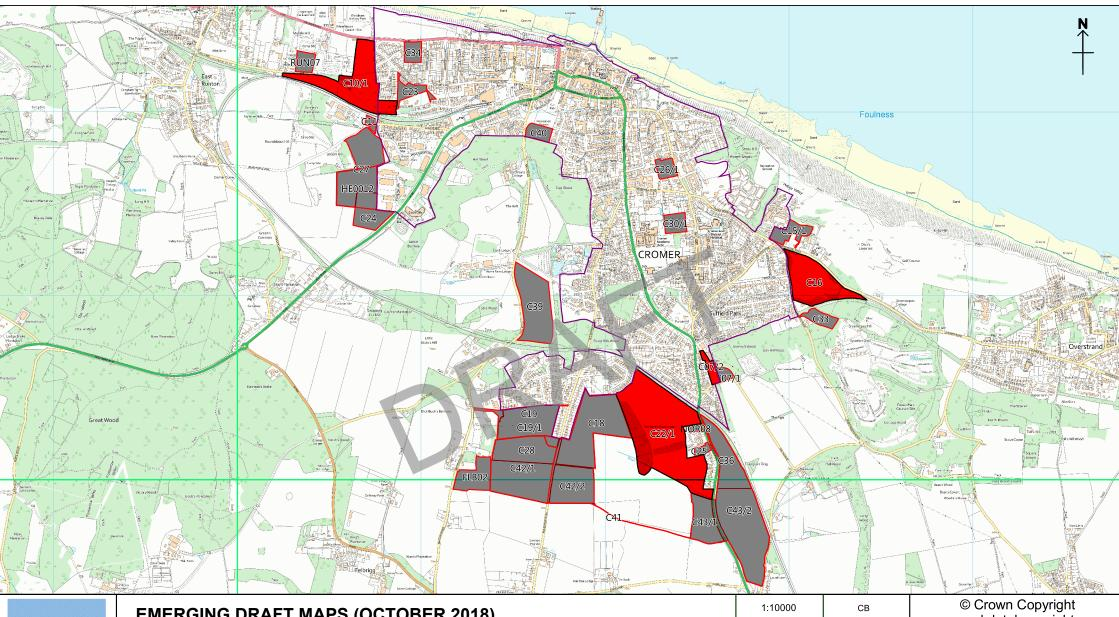


potential candidates for future public consultation. These maps are for illustrative purposes only, are not to be reproduced, and are subject to further change.

©Getmapping plc

www.northnorfolk.org





## **EMERGING DRAFT MAPS (OCTOBER 2018)**

Potential Sites in Cromer - Preferred & Alternatives Combined

Preferred Housing / Mixed Use Site

Alternative Site Considered

LDF Settlement Boundary

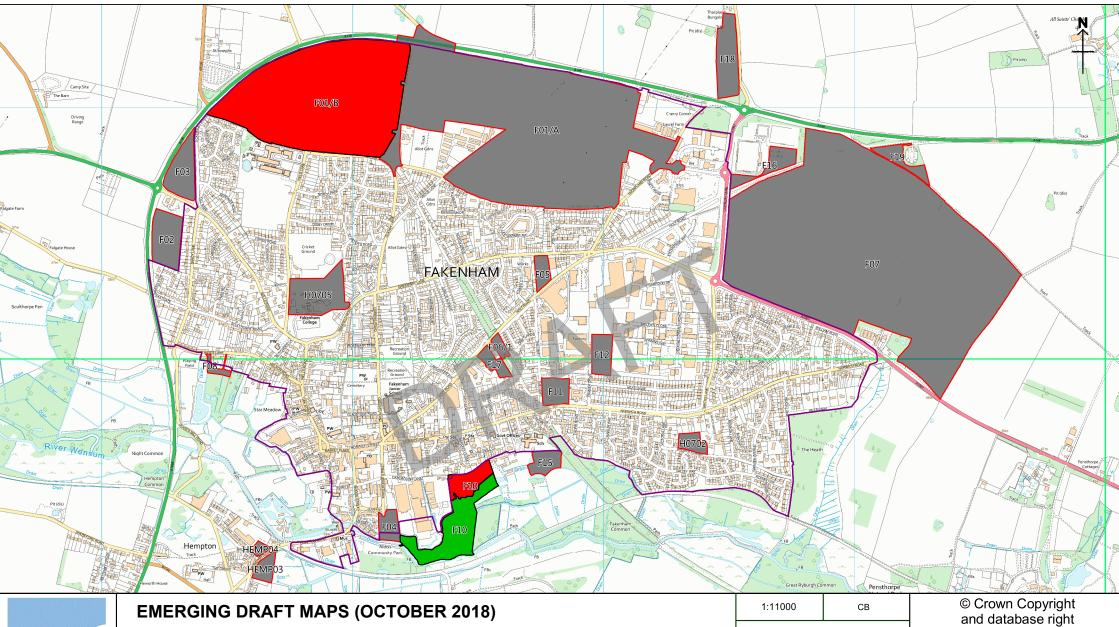
The above sites have been assessed for their suitability as potential housing or mixed-use allocations as part of the North Norfolk Local Plan. Preferred sites are highlighted in red as potential candidates for future public consultation. These maps are for illustrative purposes only, are not to be reproduced, and are subject to further change.

29/10/2018

North Norfolk District Council Council Offices, Holt Road, Cromer, Norfolk, NR27 9EN Tel: 01263 513811 Fax: 01263 515042 www.northnorfolk.org

and database right 2018 Ordnance Survey 100018623

**Aerial Photos** ©Getmapping plc





Potential Sites in Fakenham - Preferred & Alternatives Combined

Preferred Housing / Mixed Use Site

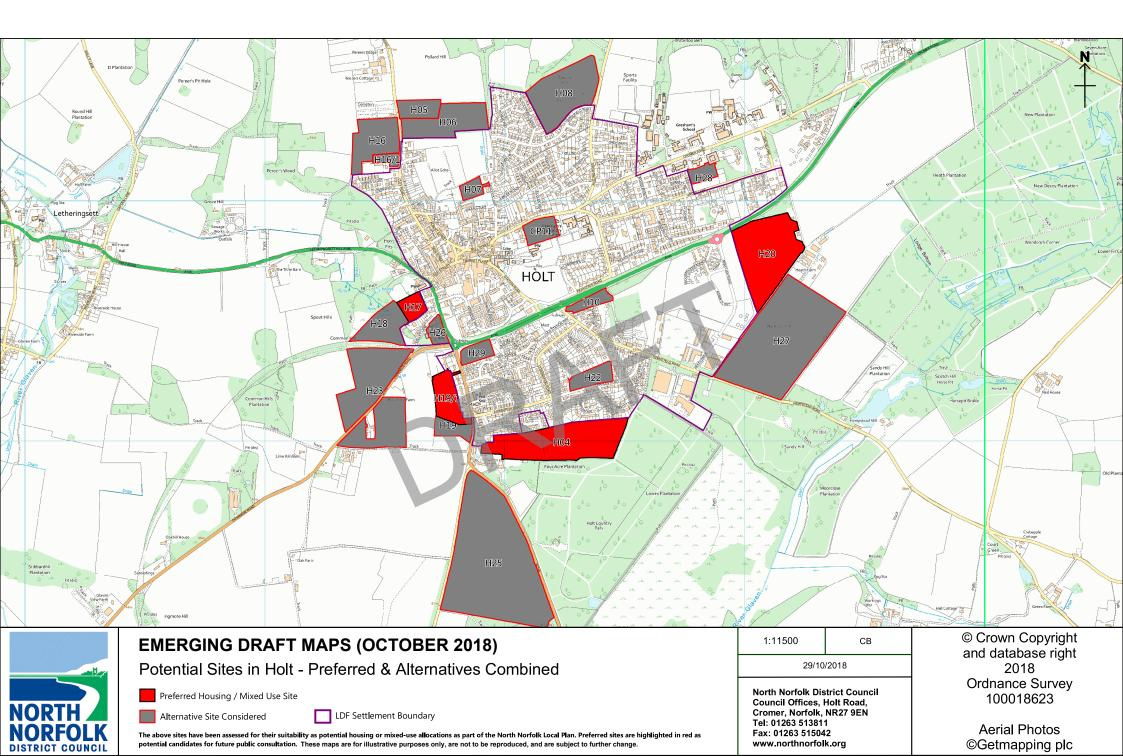
Alternative Site Considered LDF Settlement Boundary

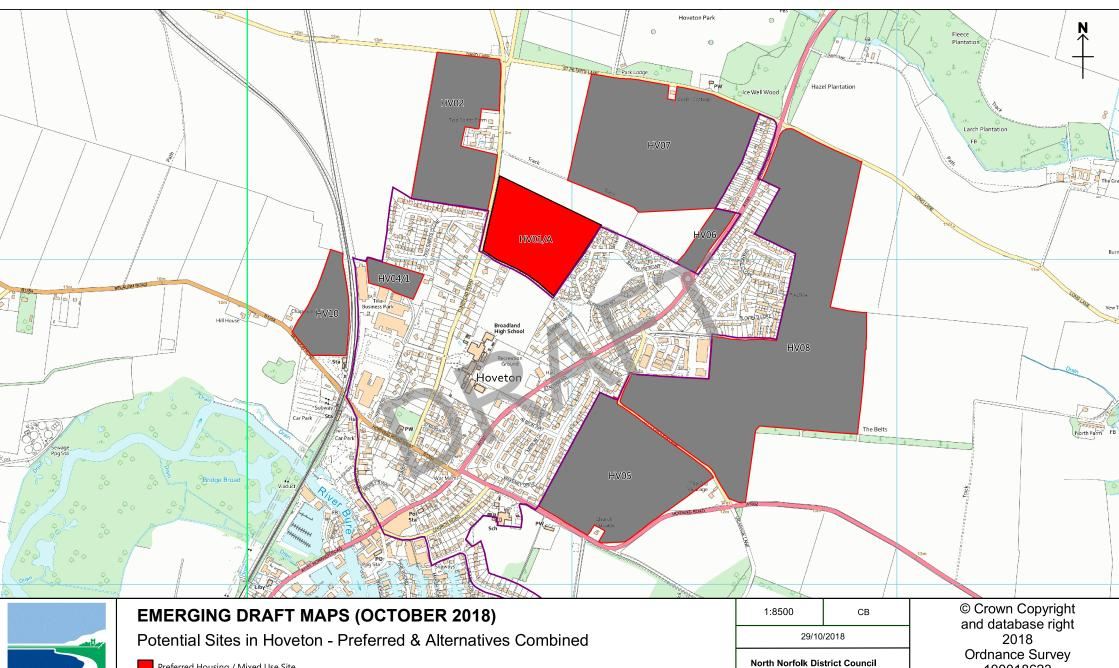
The above sites have been assessed for their suitability as potential housing or mixed-use allocations as part of the North Norfolk Local Plan. Preferred sites are highlighted in red as potential candidates for future public consultation. These maps are for illustrative purposes only, are not to be reproduced, and are subject to further change.

29/10/2018

North Norfolk District Council Council Offices, Holt Road, Cromer, Norfolk, NR27 9EN Tel: 01263 513811 Fax: 01263 515042 www.northnorfolk.org © Crown Copyright and database right 2018 Ordnance Survey 100018623

Aerial Photos ©Getmapping plc







Preferred Housing / Mixed Use Site

Alternative Site Considered

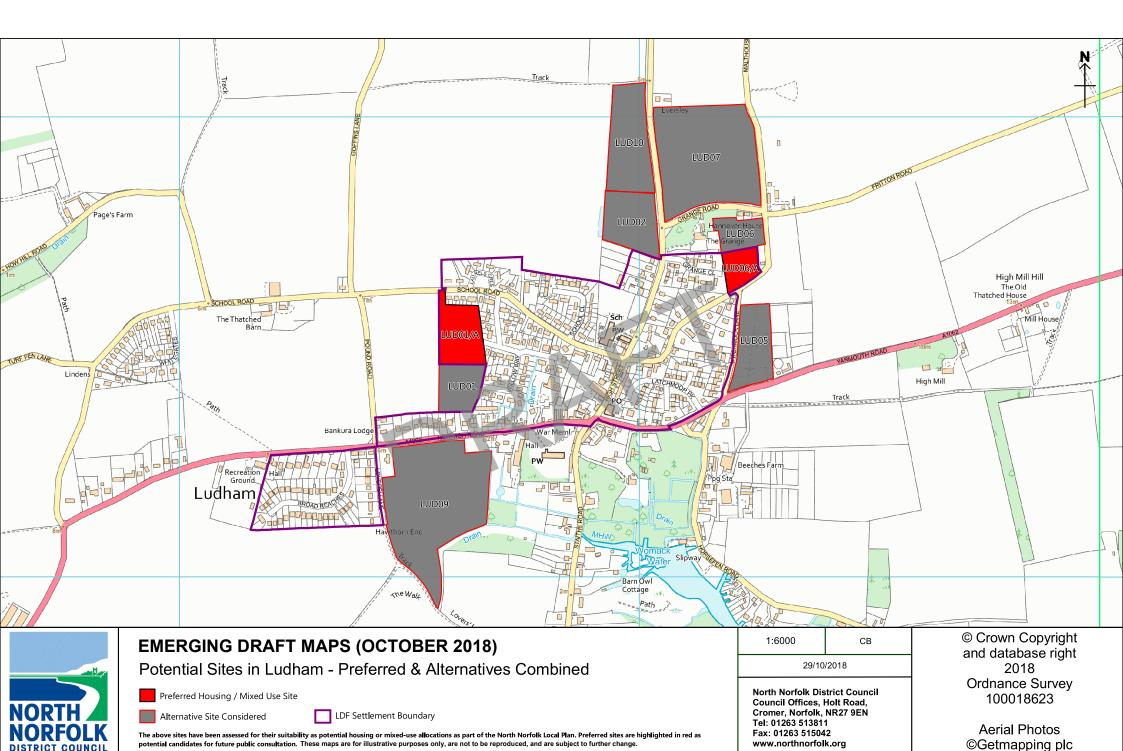
LDF Settlement Boundary

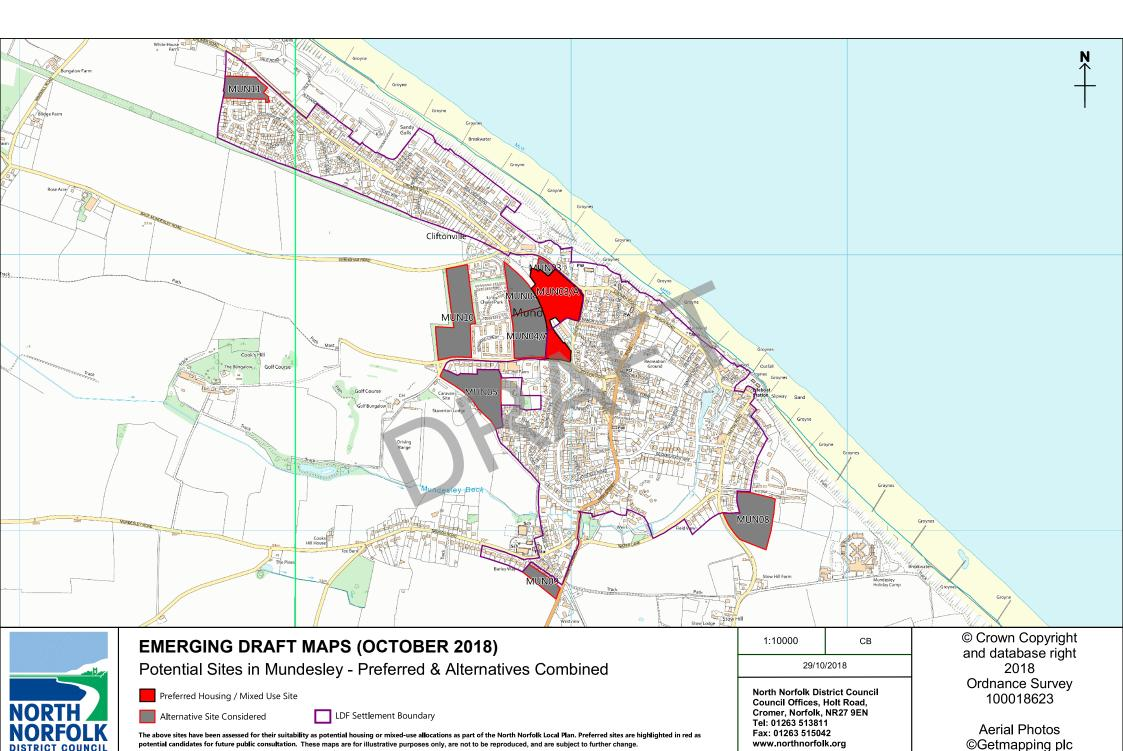
The above sites have been assessed for their suitability as potential housing or mixed-use allocations as part of the North Norfolk Local Plan. Preferred sites are highlighted in red as potential candidates for future public consultation. These maps are for illustrative purposes only, are not to be reproduced, and are subject to further change.

Council Offices, Holt Road, Cromer, Norfolk, NR27 9EN Tel: 01263 513811 Fax: 01263 515042 www.northnorfolk.org

100018623

**Aerial Photos** ©Getmapping plc





www.northnorfolk.org

potential candidates for future public consultation. These maps are for illustrative purposes only, are not to be reproduced, and are subject to further change.

